

## CENSUS OF INDIA 2011 unicef **Tahsil Profile**



**District** 

**Nandurbar** 

**Akrani** 

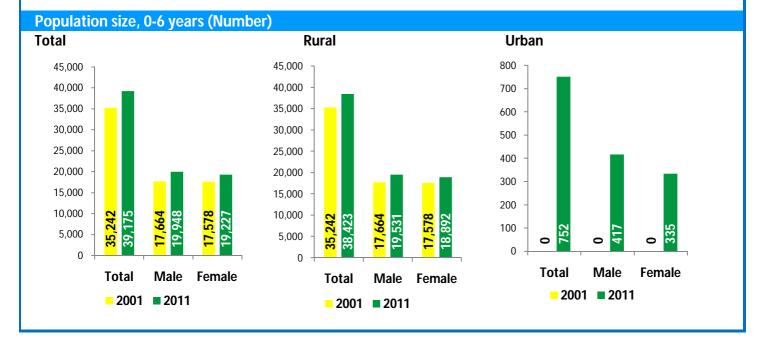
#### **PART-I Provisional Population Totals, 2011**

#### **Number of administrative units**

Administrative units	2001	2011
Number of Villages	163	162
Number of Statutory Towns	0	0
Number of Census Towns	0	1



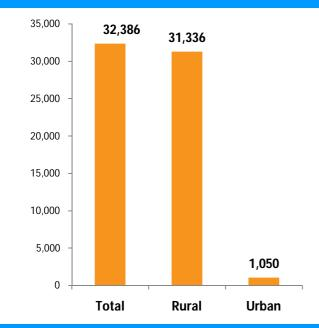
#### **Population size (Number)** Total Urban Rural 2,50,000 2,00,000 7,000 1,80,000 6,000 2,00,000 1,60,000 5,000 1,40,000 1,50,000 1,20,000 4,000 1,00,000 3,000 1,00,000 80,000 60,000 2,000 40,000 50,000 1,000 20,000 **Total** Male **Female Total** Male **Female Total** Male **Female 2001 2011 2001 2011 2001 2011**

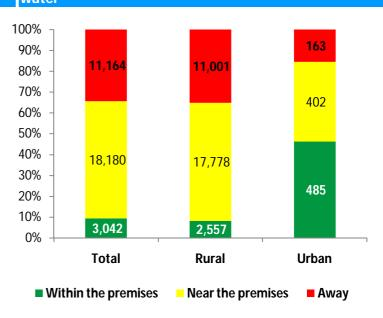


## PART- 2 Household amenities and Assets-2011

#### **Number of households**

## Distribution of households by location of drinking water

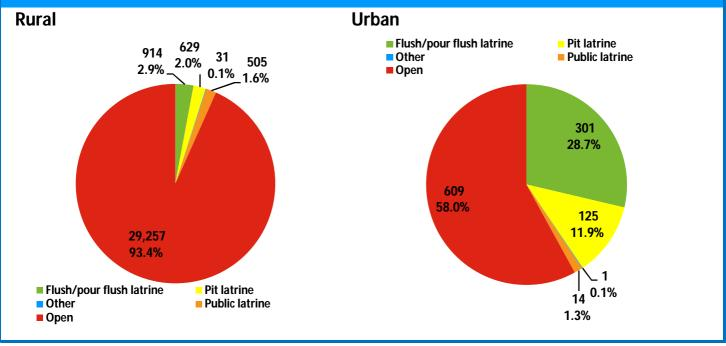




#### Distribution of households by main source of drinking water

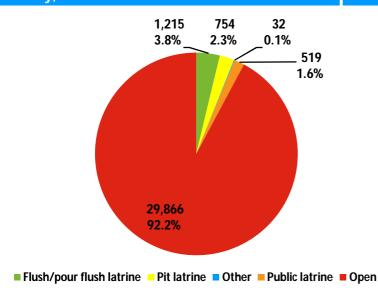
Main Source of drinking water	in numbers		in percentage			
,	Total	Rural	Urban	Total	Rural	Urban
Tapwater from treated source	759	212	547	2.3	0.7	52.1
Tapwater from un-treated source	438	335	103	1.4	1.1	9.8
Covered well	492	490	2	1.5	1.6	0.2
Un-covered well	4,208	4,207	1	13.0	13.4	0.1
Handpump	14,396	14,123	273	44.5	45.1	26.0
Tubewell/Borehole	339	264	75	1.0	0.8	7.1
Spring	8,553	8,514	39	26.4	27.2	3.7
River/Canal	3,082	3,074	8	9.5	9.8	0.8
Tank/Pond/Lake	42	42	-	0.1	0.1	0.0
Other sources	77	75	2	0.2	0.2	0.2

#### Distribution of households by type of latrine facility



## Distribution of households by type of latrine facility, Total

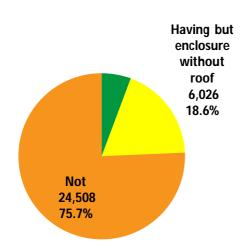
## Distribution of households by availability of latrine facility

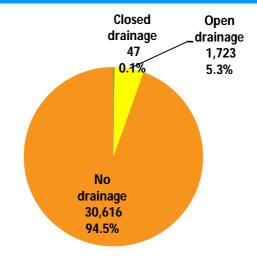


Area	Available within the premises	Public latrine	Open
Total	2,001	519	29,866
Rural	1,574	505	29,257
Urban	427	14	609

Distribution of households by availability of bathing facility within premises

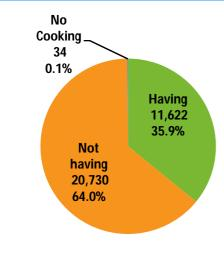
Distribution of households by type of drainage connectivity for waste water outlet

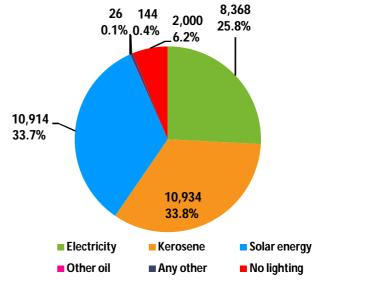




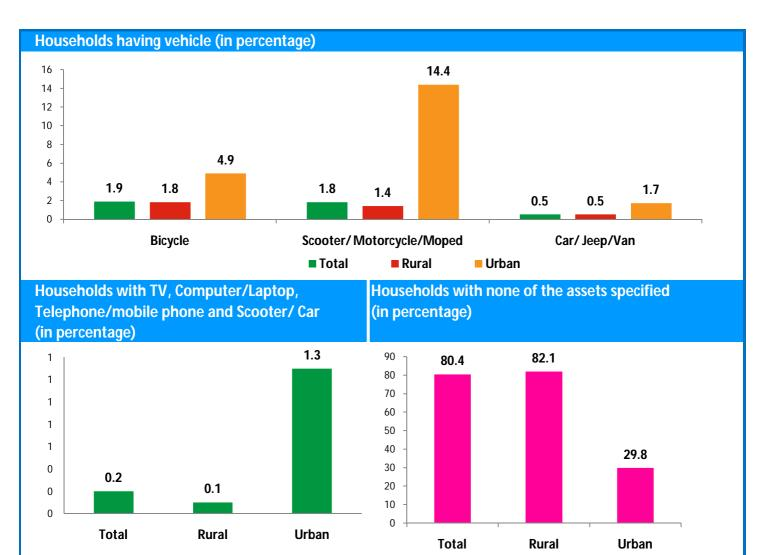
# Distribution of households by availability of separate kitchen

# Distribution of households by main source of lighting 26 144 8,368





#### Distribution of households by type of fuel used for cooking <sub>85</sub> 826 1,003 Fire-wood 4 4 34 7 3.1% \\_0.3% 2.6% 13 0.0% 0.0% 0.1% Crop residue 0.0% Cowdung cake 2,093 6.5% ■ Coal,Lignite,Charc ■ Kerosene **■ LPG/PNG ■** Electricity 28,317 87.4% **■** Biogas Any other ■ No cooking Distribution of households availing banking Households having radio/transistor and television (in percentage) services 100% 60 54.2 90% 50 80% **528** 70% 40 24,682 24,154 60% 50% 30 40% 20 30% 12.1 522 20% 10 6.3 6.1 4.6 7,704 7,182 2.9 10% 0% 0 **Total** Urban Rural Radio/Transistor **Television** ■ Yes ■ No ■ Total ■ Rural ■ Urban Households having computer/laptop with Households having landline and mobile telephone Internet and without internet (in percentage) (in percentage) 5 60 56.1 4.0 4.0 4 50 3.4 3 40 3 30 2 1.4 2 20 9.0 7.4 10 1 0.2 3.0 0.1 2.1 0.9 1.0 0.9 1.1 Computer/Laptop with Computer/Laptop Landline Mobile only **Both** Internet without Internet telephone only ■ Total ■ Rural ■ Urban ■ Total ■ Rural ■ Urban



This profile is jointly prepared by Directorate, Census operations, Maharashtra and UNICEF, field office for Maharashtra state by using DevInfo system. The profile is based on Census 2011 data. Data given in the section part-1 for the year 2011 are provisional and the section part-2 are finalized.

Please refer "Instruction manual for house listing and housing census" to get definitions and other information related to part-2, which is also available on <a href="http://www.censusindia.gov.in/2011-manuals/manuals.html">http://www.censusindia.gov.in/2011-manuals/manuals.html</a>





For more details please contact:



### Directorate of Census Operation, Maharashtra Ministry of Home Affairs, Government of India

Exchange Building IInd Floor, Sir Shiv Sagar Ramgulam Marg Ballard Estate, **Mumbai - 400 001** 

Telephone: 022-22615494, 22617950

E-mail: dco-mah.rgi@censusindia.gov.in

#### **United Nations Children's Fund**

Field office for Maharashtra state 19,Parsi Panchayat Road, Andheri (East), **Mumbai - 400 069** 

Telephone: 022-28269727, 28253663

E-mail: annair@unicef.org

nigamganesh@yahoo.com