

CENSUS OF INDIA 2011 unicef **Tahsil Profile**



District

Amravati

Tahsil

Chikhaldara

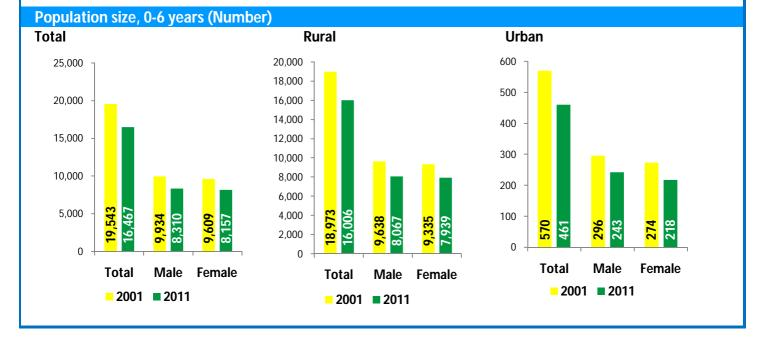
PART-I Provisional Population Totals, 2011

Number of administrative units

Administrative units	2001	2011
Number of Villages	197	193
Number of Statutory Towns	1	1
Number of Census Towns	0	0



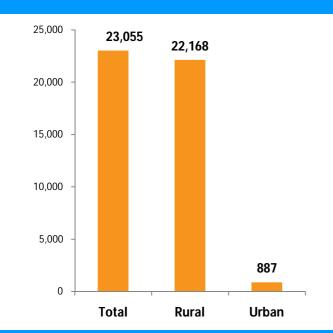
Population size (Number) Total Urban Rural 1,40,000 1,20,000 6,000 1,20,000 1,00,000 5,000 1,00,000 80,000 4,000 80,000 60,000 3,000 60,000 40,000 2,000 40,000 20,000 1,000 20.000 **Total** Male **Female Total** Male **Female Total** Male **Female 2001 2011 2001 2011 2001 2011**

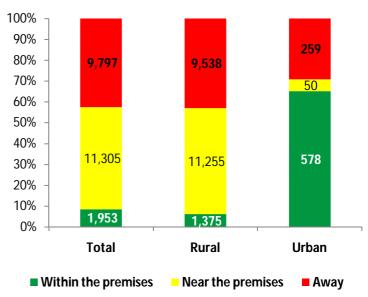


PART- 2 Household amenities and Assets-2011

Number of households

Distribution of households by location of drinking water

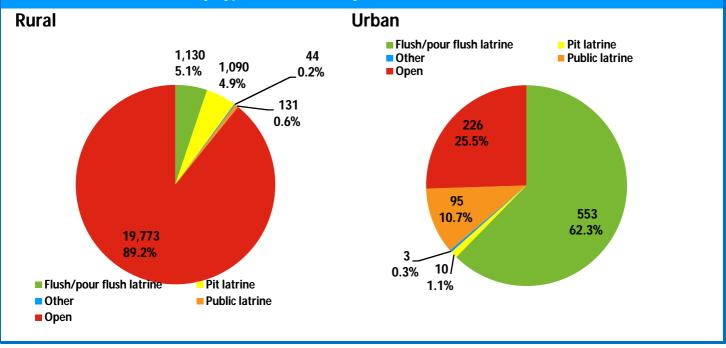




Distribution of households by main source of drinking water

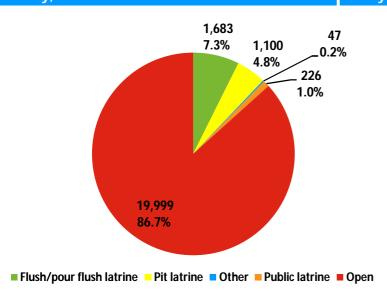
Main Source of drinking water	in numbers			in percentage		
•	Total	Rural	Urban	Total	Rural	Urban
Tapwater from treated source	3,929	3,181	748	17.0	14.3	84.3
Tapwater from un-treated source	3,273	3,214	59	14.2	14.5	6.7
Covered well	1,017	1,011	6	4.4	4.6	0.7
Un-covered well	5,988	5,927	61	26.0	26.7	6.9
Handpump	8,518	8,517	1	36.9	38.4	0.1
Tubewell/Borehole	116	116	-	0.5	0.5	0.0
Spring	15	15	-	0.1	0.1	0.0
River/Canal	171	171	-	0.7	0.8	0.0
Tank/Pond/Lake	12	12	-	0.1	0.1	0.0
Other sources	16	4	12	0.1	0.0	1.4

Distribution of households by type of latrine facility



Distribution of households by type of latrine facility, Total

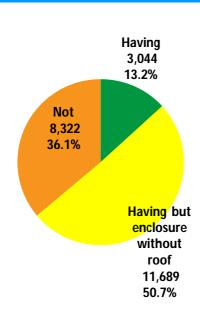
Distribution of households by availability of latrine facility

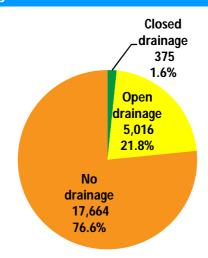


Area	Available within the premises	Public latrine	Open
Total	2,830	226	19,999
Rural	2,264	131	19,773
Urban	566	95	226

Distribution of households by availability of bathing facility within premises

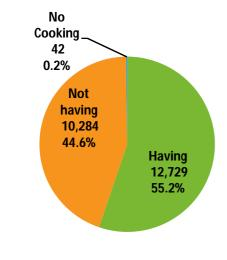
Distribution of households by type of drainage connectivity for waste water outlet

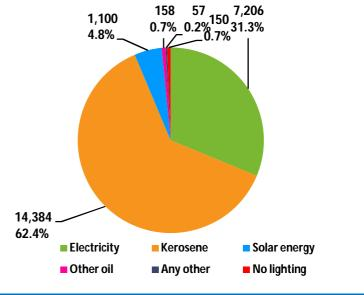


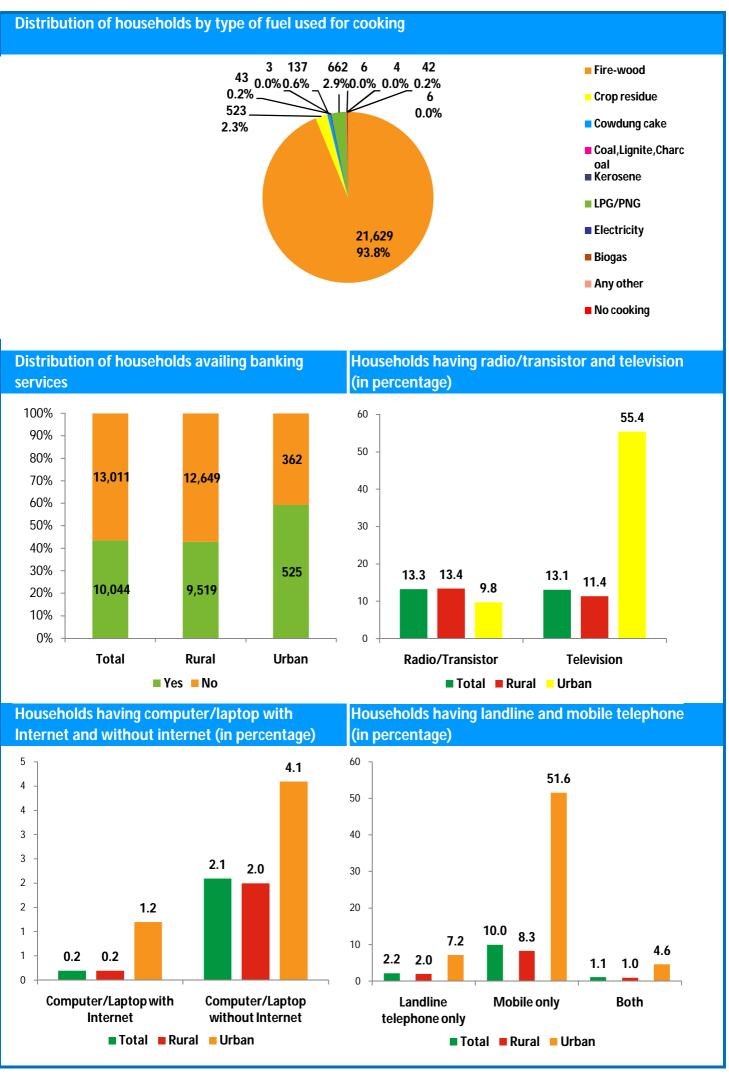


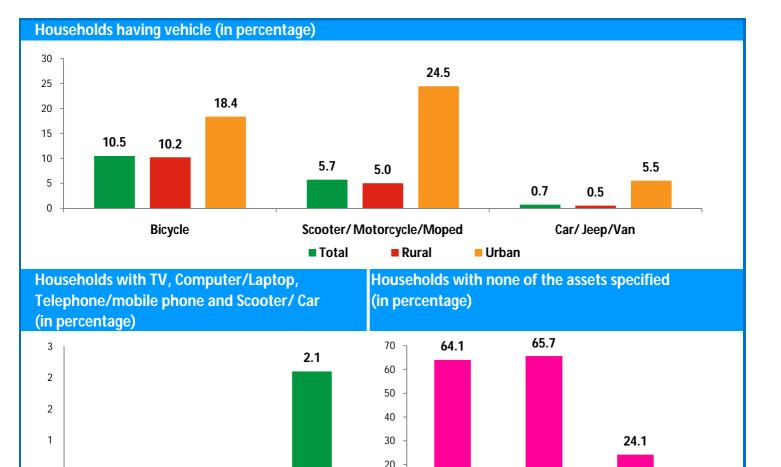
Distribution of households by availability of separate kitchen

Distribution of households by main source of lighting









This profile is jointly prepared by Directorate, Census operations, Maharashtra and UNICEF, field office for Maharashtra state by using DevInfo system. The profile is based on Census 2011 data. Data given in the section part-1 for the year 2011 are provisional and the section part-2 are finalized.

Urban

10

Total

Please refer "Instruction manual for house listing and housing census" to get definitions and other information related to part-2, which is also available on http://www.censusindia.gov.in/2011-manuals/manuals.html





1

0

0.2

Total

For more details please contact:



Urban

Directorate of Census Operation, Maharashtra Ministry of Home Affairs, Government of India

0.1

Rural

Exchange Building IInd Floor, Sir Shiv Sagar Ramgulam Marg Ballard Estate, **Mumbai - 400 001**

Telephone: 022-22615494, 22617950

E-mail: dco-mah.rgi@censusindia.gov.in

United Nations Children's Fund

Field office for Maharashtra state 19,Parsi Panchayat Road, Andheri (East), **Mumbai - 400 069**

Rural

Telephone: 022-28269727, 28253663

E-mail: annair@unicef.org

nigamganesh@yahoo.com