

CENSUS OF INDIA 2011 unicef **Tahsil Profile**



District

Nashik

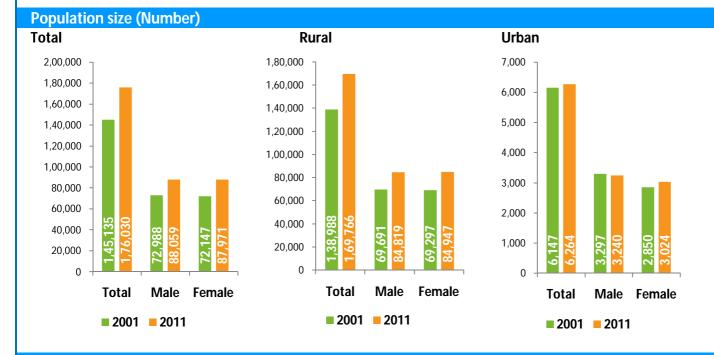
Surgana

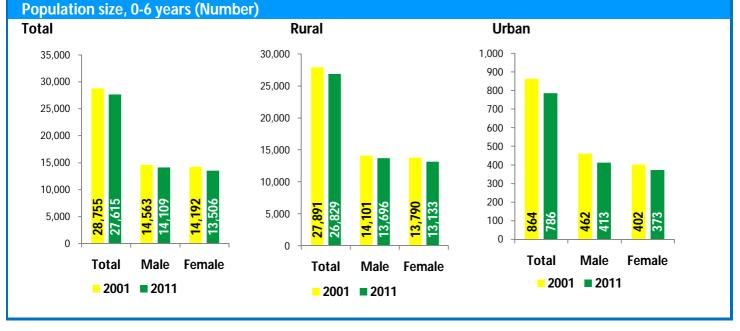
PART-I Provisional Population Totals, 2011

Number of administrative units

Administrative units	2001	2011
Number of Villages	190	190
Number of Statutory Towns	0	0
Number of Census Towns	1	1



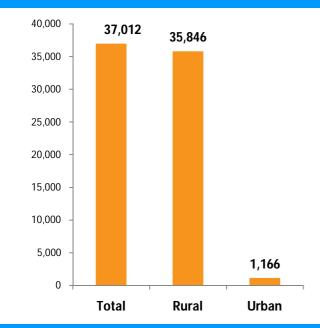


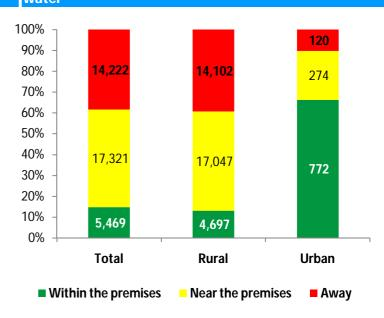


PART- 2 Household amenities and Assets-2011

Number of households

Distribution of households by location of drinking water

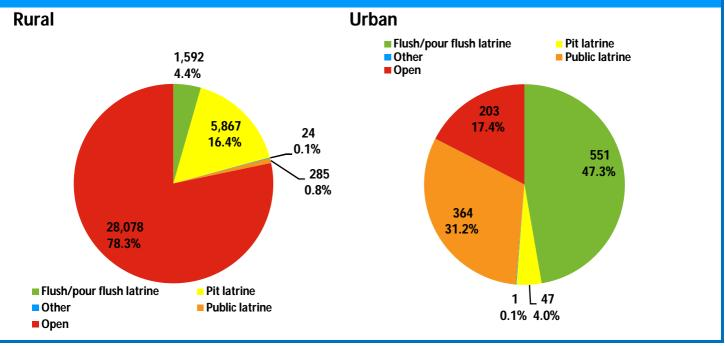




Distribution of households by main source of drinking water

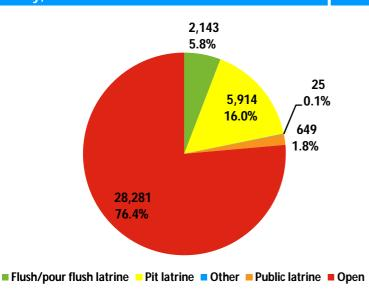
Main Source of drinking water	in numbers		in percentage			
	Total	Rural	Urban	Total	Rural	Urban
Tapwater from treated source	2,296	1,710	586	6.2	4.8	50.3
Tapwater from un-treated source	6,121	5,745	376	16.5	16.0	32.2
Covered well	1,946	1,935	11	5.3	5.4	0.9
Un-covered well	18,897	18,848	49	51.1	52.6	4.2
Handpump	4,788	4,742	46	12.9	13.2	3.9
Tubewell/Borehole	95	86	9	0.3	0.2	0.8
Spring	1,915	1,892	23	5.2	5.3	2.0
River/Canal	677	620	57	1.8	1.7	4.9
Tank/Pond/Lake	251	250	1	0.7	0.7	0.1
Other sources	26	18	8	0.1	0.1	0.7

Distribution of households by type of latrine facility



Distribution of households by type of latrine facility, Total

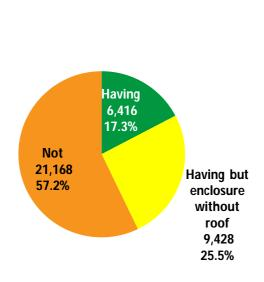
Distribution of households by availability of latrine facility

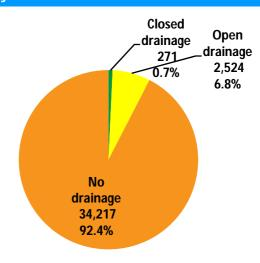


Area	Available within the premises	Public latrine	Open
Total	8,082	649	28,281
Rural	7,483	285	28,078
Urban	599	364	203

Distribution of households by availability of bathing facility within premises

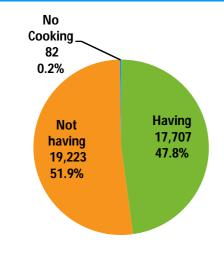
Distribution of households by type of drainage connectivity for waste water outlet

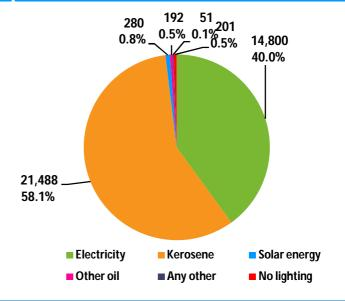


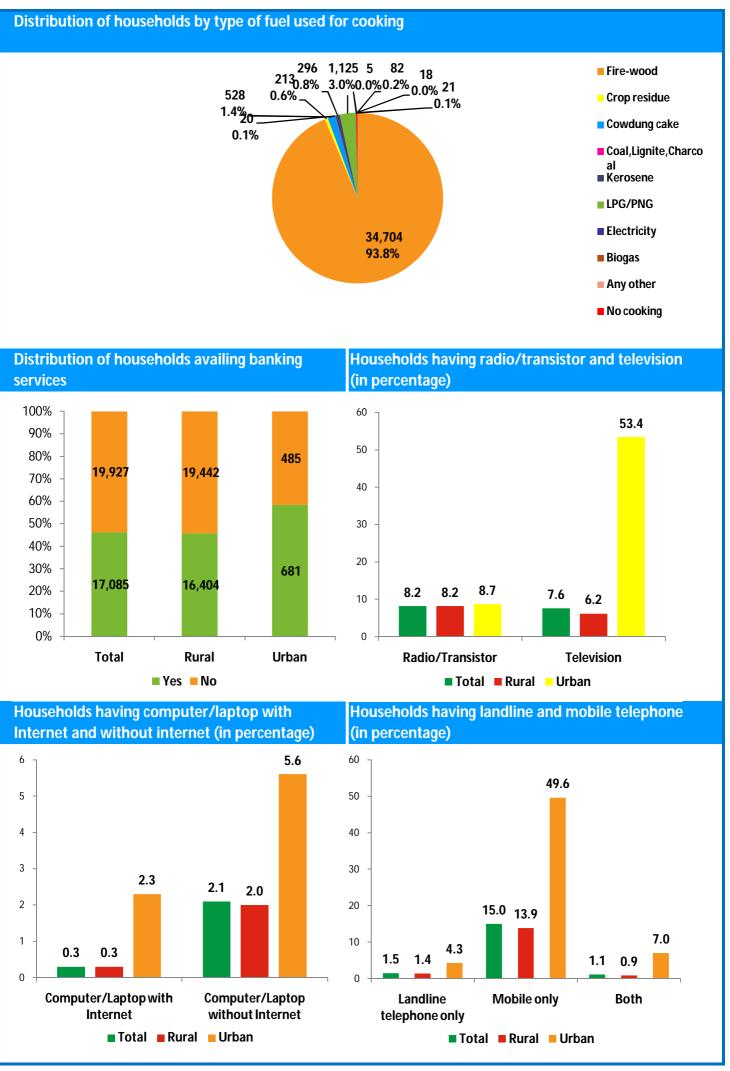


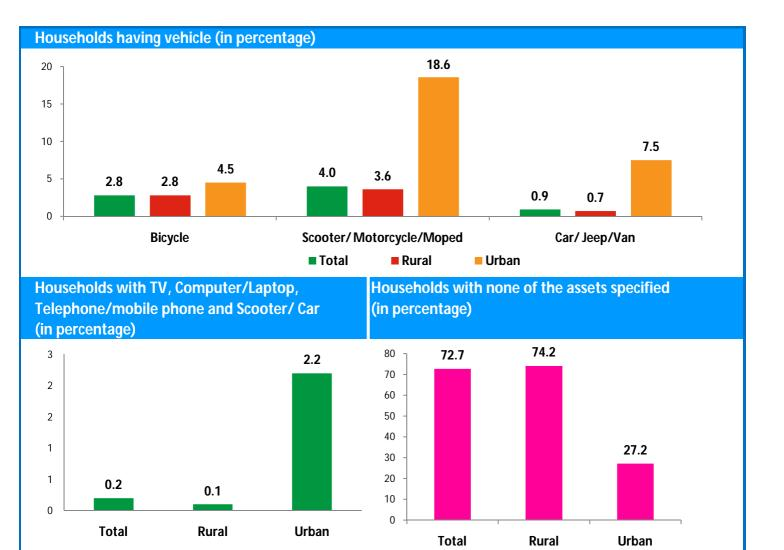
Distribution of households by availability of separate kitchen

Distribution of households by main source of lighting









This profile is jointly prepared by Directorate, Census operations, Maharashtra and UNICEF, field office for Maharashtra state by using DevInfo system. The profile is based on Census 2011 data. Data given in the section part-1 for the year 2011 are provisional and the section part-2 are finalized.

Please refer "Instruction manual for house listing and housing census" to get definitions and other information related to part-2, which is also available on http://www.censusindia.gov.in/2011-manuals/manuals.html





For more details please contact:



Directorate of Census Operation, Maharashtra Ministry of Home Affairs, Government of India

Exchange Building IInd Floor, Sir Shiv Sagar Ramgulam Marg Ballard Estate, **Mumbai - 400 001**

Telephone: 022-22615494, 22617950

E-mail: dco-mah.rgi@censusindia.gov.in

United Nations Children's Fund

Field office for Maharashtra state 19,Parsi Panchayat Road, Andheri (East), **Mumbai - 400 069**

Telephone: 022-28269727, 28253663

E-mail: annair@unicef.org

nigamganesh@yahoo.com