

**District** 

# CENSUS OF INDIA 2011 unicef **Tahsil Profile**



### Palghar

#### **PART-I Provisional Population Totals, 2011**

Tahsil

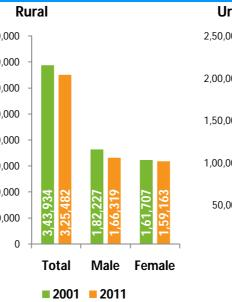
#### Number of administrative units

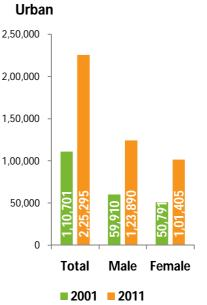
Administrative units	2001	2011
Number of Villages	208	203
Number of Statutory Towns	1	1
Number of Census Towns	6	11

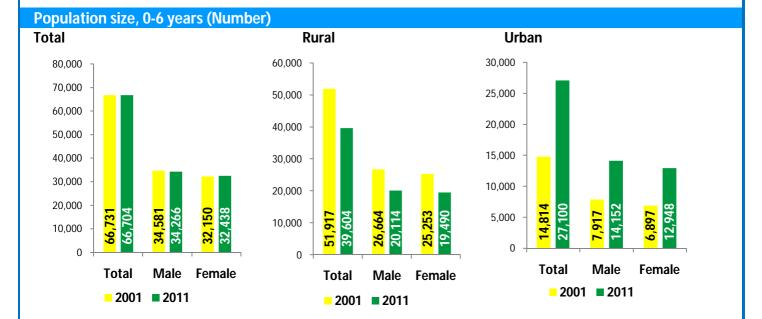
Thane



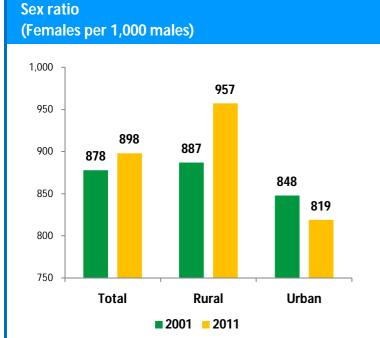
**Population size (Number)** Total Rural 6,00,000 4,00,000 3,50,000 5,00,000 3,00,000 4,00,000 2,50,000 2,00,000 3,00,000 1,50,000 2,00,000 1,00,000 43.93 ,42,13 12,49 1,00,000 50,000 0 0 Total Male Female Total 2001 2011







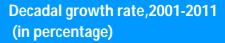
**Tahsil Profile** 

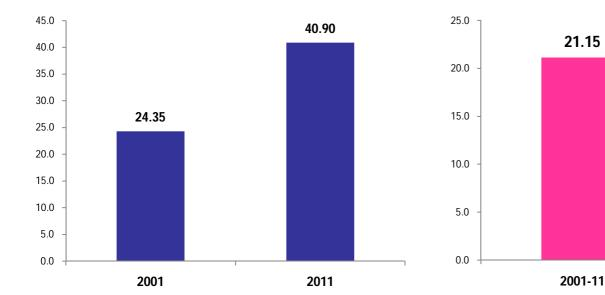


#### (Females per 1,000 males) 980 969 960 947 947 930 940 915 920 900 871 880 860 840 820 Total Rural Urban 2001 2011

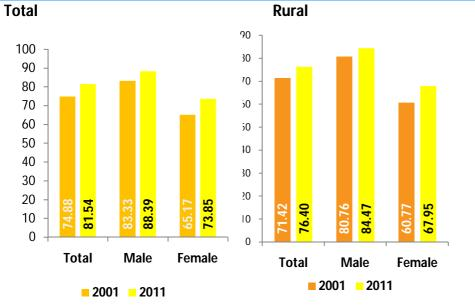
Child sex ratio (0-6 years),

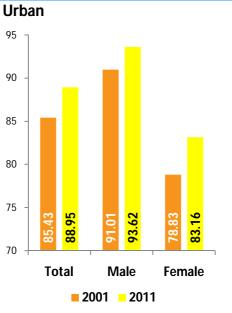
Share of urban population to total population (in percentage)



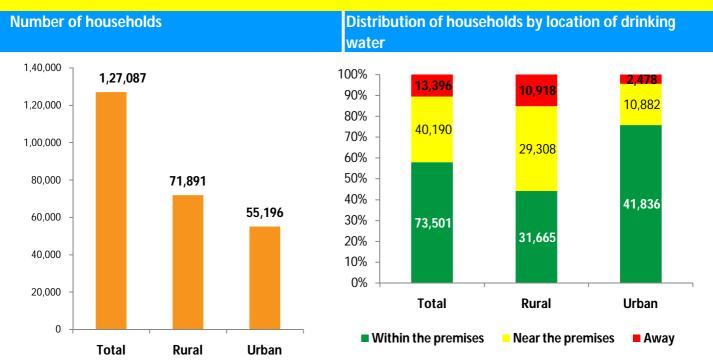








### PART- 2 Household amenities and Assets-2011

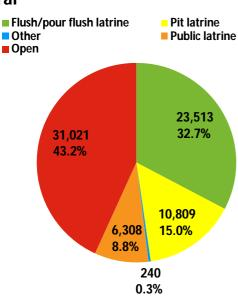


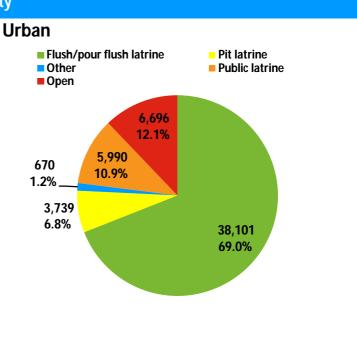
#### Distribution of households by main source of drinking water

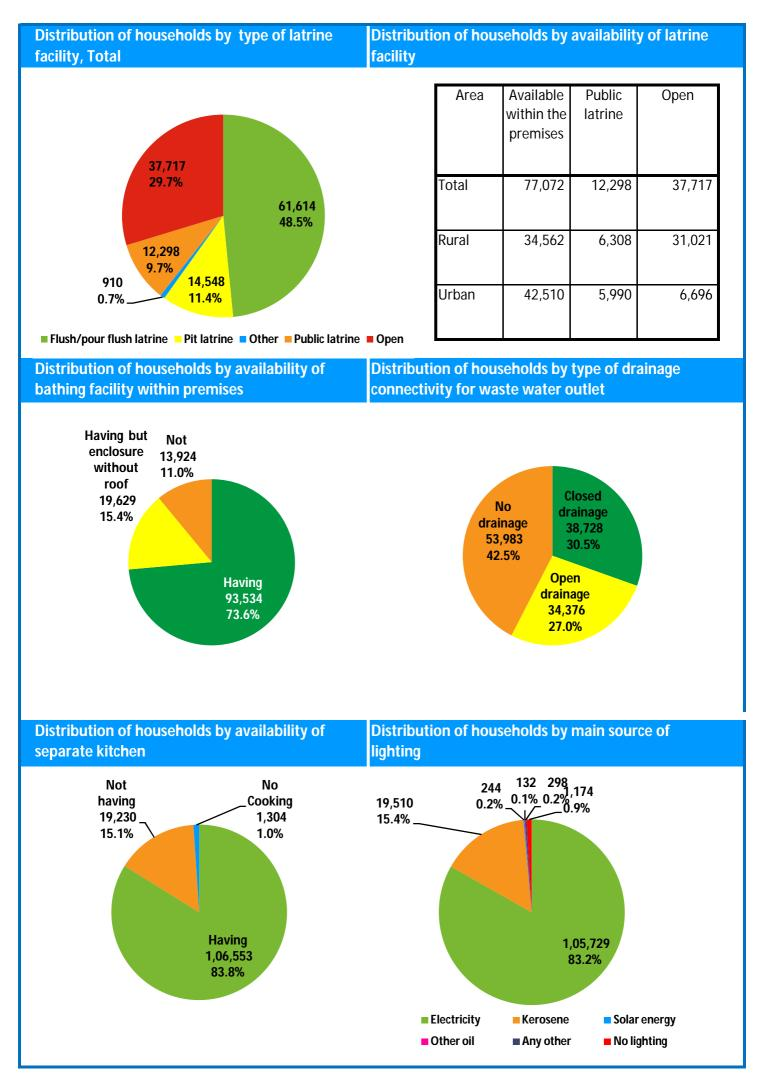
Main Source of drinking water	in numbers			in percentage		
	Total	Rural	Urban	Total	Rural	Urban
Tapwater from treated source	64,851	24,616	40,235	51.0	34.2	72.9
Tapwater from un-treated source	7,753	4,951	2,802	6.1	6.9	5.1
Covered well	3,364	3,175	189	2.6	4.4	0.3
Un-covered well	17,673	17,313	360	13.9	24.1	0.7
Handpump	17,746	11,761	5,985	14.0	16.4	10.8
Tubewell/Borehole	14,293	8,905	5,388	11.2	12.4	9.8
Spring	191	151	40	0.2	0.2	0.1
River/Canal	294	276	18	0.2	0.4	0.0
Tank/Pond/Lake	148	131	17	0.1	0.2	0.0
Other sources	774	612	162	0.6	0.9	0.3

#### Distribution of households by type of latrine facility

Rural



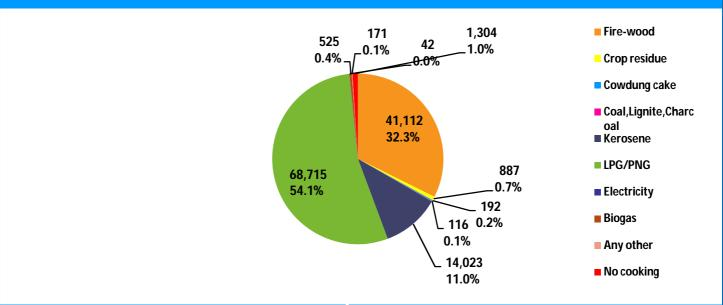




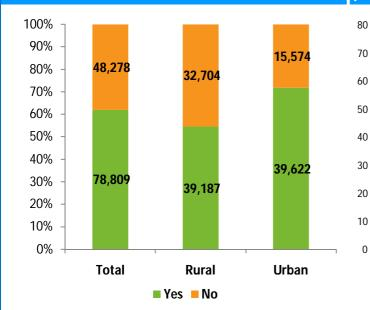
Tahsil Profile


Census of India, 2011

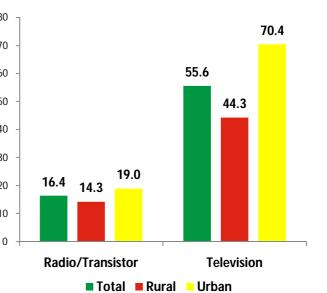
#### Distribution of households by type of fuel used for cooking

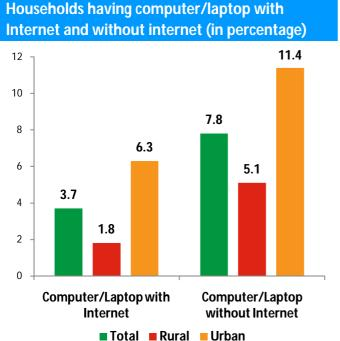


Distribution of households availing banking services

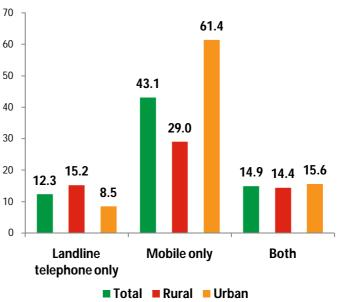






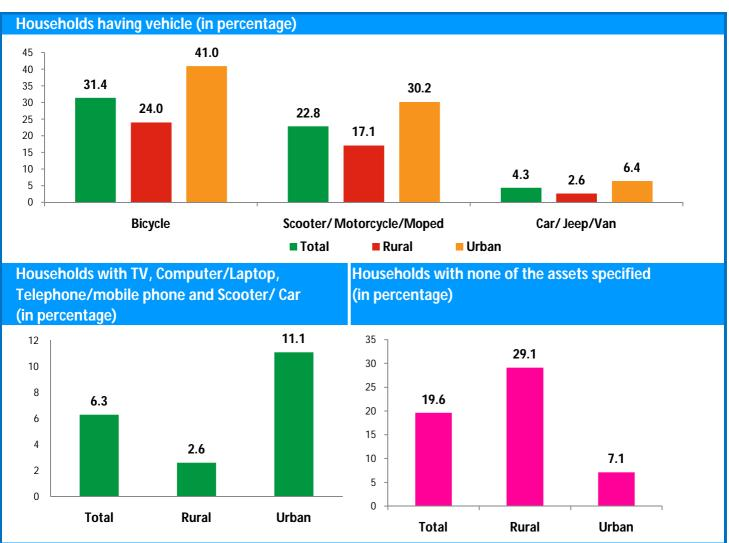


## Households having landline and mobile telephone (in percentage)



Tahsil Profile

Census of India, 2011



This profile is jointly prepared by Directorate, Census operations, Maharashtra and UNICEF, field office for Maharashtra state by using DevInfo system. The profile is based on Census 2011 data. Data given in the section part-1 for the year 2011 are provisional and the section part-2 are finalized.

Please refer "Instruction manual for house listing and housing census" to get definitions and other information related to part-2, which is also available on *http://www.censusindia.gov.in/2011-manuals/manuals.html* 





For more details please contact :

# unicef 🥴

### Directorate of Census Operation, Maharashtra

#### Ministry of Home Affairs, Government of India

Exchange Building IInd Floor, Sir Shiv Sagar Ramgulam Marg Ballard Estate, **Mumbai - 400 001** 

Telephone : 022-22615494, 22617950

E-mail: dco-mah.rgi@censusindia.gov.in

#### United Nations Children's Fund Field office for Maharashtra state 19,Parsi Panchayat Road, Andheri (East), Mumbai - 400 069 Telephone : 022- 28269727, 28253663 E-mail: annair@unicef.org nigamganesh@yahoo.com