Sr.No.	Name of Village		Khasra no. of area under Aravalli Plantation	Area in Ha	Khas	sra No. of area under sec. 4 and 5 overlapped with Aravalli Plantation	Overlappr ed area in
		Rect. No.			Rect.		На
			Killa No		No.	Killa No.	
1	2	3	4	5	6	7	8
	Sarai	28	1,10,11,12,19,20,21,22	21			
1	Khawaia	20	4,5,6,7,8,13 to 18, 23 to 25	21			
		32	4 to 7, 14 to 17, 24,25				
		33	1,3 to 8, 10,11,13 to 25				
		34	1,10,11,20,21				
	-	41	1				
		42	1 to 5				
		43	4, 5				
							1
2	Bhankri		1 to 15, 16 min, 17 to 19, 20 min	42		1 to 20	
	Khori			232			
3	Jamalpur	1	16 to 18, 22 to 25	232	1	16 to 18, 22 to 25	
	Vaniapai	2	14 to 25		2	14 to 25	
		3	7, 8,9, 11, 12, 15 , 16, 17, 18, 20 , 22, 23, 24				
		8	1 to 25		8	1 to 25	
		9	2 to 25		9	2 to 25	
		12	1 to 25		12	1 to 25	
		13	1 to 25		13	1 to 25	
		24	1 to 10		24	1 to 10	
		25	1 to 8		25	1 to 8	_
4	Sirohi	1	1, 2, 3, 4, 5/1, 6/1, 6/2, 7 to 10	84			
		2	2/2				
		3	1/1, 1/2, 2, 9 to 12, 19 to 23				
		4	3 to 8, 12 to 19, 21 to 25				
		5	16, 25		5	16, 25	
		6	1/1, 1/2, 2/1, 2/2, 3 to 8, 9/1, 9/2, 10, 11, 12/1, 12/2, 13 to 16		6	1/2, 2/1, 9/2, 10, 11, 12/1, 19/2, 20,21/1, 22/1	

FARIDABAD

Sr.No.	Name of Village		Khasra no. of area under Aravalli Plantation	Area in Ha	Khas	ra No. of area under sec. 4 and 5 overlapped with Aravalli Plantation	Overlappr ed area in
		Rect. No.	Killa No		Rect. No.	Killa No.	На
			17/1, 17/2, 18, 19/1, 19/2, 20, 21/1, 21/2, 22, 23, 24/1, 24/2, 25				
		7	1/1, 1/2, 2/1, 3, 4, 7, 8, 9, 10/1, 10/2, 11/1, 11/2, 12 to 14, 16/1, 17 to 24, 25/1				
		14	1/1, 1/2, 2, 3/1, 3/2, 4/1, 4/2, 5/1, 5/2, 6 7/1, 7/2,		14	1/1, 10/2, 11/1, 20/2, 21/1	
			8, 9, 10/1, 10/2, 11/1, 11/2, 12, 13/1,				
			20/1, 20/2, 21/1, 21/2,				
		15	5, 6, 7, 14 to 17, 23 to 25		15	5 to 7, 14 to 17, 23 to 25	
		16	3 to 8, 13 to 19, 22 to 25		16	3 to 8, 13 to 19, 22 to 25	
		17	1/1,10/1, 11/1,		17	1/1, 10/1, 11/1, 20/3, 21/1	
			20/3, 21/1, 21/2, 22/1, 22/2				
		29	1/1, 1/2, 2/1, 9/2, 10/3, 10/1, 10/2, 11/1		29	1/1	
		64					
]							
5	Dhauj	1	18, 21 to 23	151	1	18, 21 to 23	
		2	20,21		2	20,21	
		3	1 to 4, 6, 8 to 25		3	1 to 4, 6, 8 to 25	
		4	5 to 8, 13 to 18, 23 to 25		4	5 to 8, 13 to 18, 23 to 25	
		5	2 to 9, 12 to 19, 22 to 25		5	2 to 9, 12 to 19, 22 to 25	
		6	1 to 25		6	1 to 25	
		7	1, 2, 8 to13, 17 to 24		7	1, 2, 8 to 13, 17 to 24	
		8	10 to 12, 19 to 23		8	10 to 12, 19 to 23	
		9	1 to 25		9	1 to 25	
		10	1 to 25	1	10	1 to 25	
		11	2 to 9, 12 to 19, 22 to 25		11	2 to 9, 12 to 19, 22 to 25	
		12	1 to 10, 13 to 17, 24, 25		12	1 to 10, 13 to 17, 24, 25	
		13	1 to 25		13	1 to 25	
		14	1 to 25		14	1 to 25	
		15	1 to 25		15	1 to 25	
		16	9 to 12, 19 to 21, 22/1		16	9 to 12, 19 to 21, 22/1	
		24	1,2/1,9/2,10,11,12/1,19/2,20,21,22/1				
		25	1 to 25		25	1 to 25	
		26	1 to 25		26	1 to 25	
		27	1 to 25		27	1 to 25	

Sr.No.	Name of Village		Khasra no. of area under Aravalli Plantation	Area in Ha	Khas	ara No. of area under sec. 4 and 5 overlapped with Aravalli Plantation	Overlappr ed area in
		Rect. No.	Killa No	_	Rect. No.	Killa No.	На
		28	4 to 6, 15,16,25		28	4 to 6, 15,16,25	+
			9, 10, 11, 12, 19, 20, 21, 22		20	1 10 0, 10,10,20	+
			6, 7, 14, 15, 16, 17, 24, 25				
	1		4, 5, 6, 7, 14, 15, 16, 17, 24, 25				
			1, 2, 9, 10, 11, 12, 13, 18, 19, 20, 21, 22, 23				
	1		1, 2, 3, 8, 9, 10, 11, 12, 13, 18, 19, 22, 23				
			4, 5, 6				
			12/2, 18, 19, 22, 23, 24				-
			1 to 25				
							+
6	Anangpur		11min, 12min, 36min, 37min, 43min, 44min, 47min, 48, 49min, 50min, 51min, 53min	180		11min, 12min, 36min, 37min, 43min, 44min, 47min, 48, 49min, 50min, 51min, 53min	
			54min, 55min, 56min, 57min, 58min, 1379min, 1387min, 1378, 1388min			54min, 55min, 56min, 57min, 58min, 1379min, 1387, 1378min, 1388	
7	Silakhari			66			
		1	16, 17, 23 to 25		1	16, 17, 23 to 25	
			21		2	21	
		3	1, 9 to 12, 19 to 22		3	1, 9 to 12, 19 to 22	
			3 to 9, 12 to 19, 21 to 25		4	3 to 9, 12 to 19, 21 to 25	
			1 to 25		5	1 to 25	1
		6	1,2,6, 9 to12, 14 to 17, 18/1,18/2, 19 to 25		6	1,2,6, 9 to12, 14 to 17, 18/1,18/2, 19 to 25	
			10,11, 19 to 21, 22/1		7	10,11, 19 to 21, 22/1	T
			1/1,10/2		9	1/1,10/2	1
	I	10	1 to 5, 6/2, 7 to 14, 15/1	1	10	1 to 5, 6/2, 7 to 14, 15/1	1
		12	6, 13 to 15		12	6, 13 to 15	
8	PALI	35	25	405	35	25	1
		36	3 to 9, 11 to 25		36	3 to 9, 11 to 25	1
			1 to 25		37	1 to 25	1
		42	19, 20, 21, 22, 23		42	19, 20, 21, 22, 23	
			6 to 25		43	6 to 25	
		44	1 to 25		44	1 to 25	
			1 to 25		45	1 to 25	

Sr.No.	Name of Village		Khasra no. of area under Aravalli Plantation	Area in Ha	Khas	ara No. of area under sec. 4 and 5 overlapped with Aravalli Plantation	Overlappr ed area in
		Rect. No.			Rect.		На
			Killa No		No.	Killa No.	
		46	4,5,6,7, 13 to 18, 22 to 25			4,5,6,7, 13 to 18, 22 to 25	
		54	6,15,16,24,25		54	6,15,16,24,25	
		55	1 to 25		55	1 to 25	
		56	1 to 25		56	1 to 25	
		57	1 to 25		57	1 to 25	
		58	1 to 25		58	1 to 25	
		59	1 to 25		59	1 to 25	
		60	1 to 25		60	1 to 4, 6 to 25	
		62	1 to 25				
		63	1 to 25				
		64	1 to 25		İ		1
		65	1 to 25				
		66	1 to 25				
		67	1 to 25				
		68	4,5,6,7,14,15,16,17,24,25				
		69	4,5,6,7,13,14,15,16,17,18,23,24,25				
		76	1,2,9,10,11,12,19,20,21,22				
		78	1 to 25				
		79	1 to 25				
		80	1 to 25				
		81	1 to 25				
		82	1 to 25				
		86	1 to 25				
		87	1 to 25				
		88	1 to 25				
		89	4,5,6,7,15,16,17,18,24,25				
		95	3,4,5,6,7,8,16,17,18,19,20,21,23,24,25				
		96	1 to 25				
		97	1 to 25				
		98	1 to 25				
		99	1 to 25				
		100	1,10,19,20,21				
		103	1,2,3,4/1,5/1,7/2,8/2,9,10				
		104	1 to 25				
		105	1 to 25				
		106	1 to 25				
		110	3 to8, 14,15,16,17,24,25				
		111	1 to 25		111	13 to 18, 23 to 25	

Sr.No.	Name of Village		Khasra no. of area under Aravalli Plantation	Area in Ha	Khas	sra No. of area under sec. 4 and 5 overlapped with Aravalli Plantation	Overlappr ed area in
		Rect. No.			Rect.		На
			Killa No		No.	Killa No.	
		112	1 to 25		112	11 to 25	
		122	1 to 25			1 to 4, 7 to 25,	
		123	1 to 25		123	1 to 25	
		124	1 to 25		124	3 to 8, 13 to 18, 23 to 25	
		128	1 to 25				
		129	1 to 25		129	13 to 18, 23 to 25	
		130	1 to 25		130	1 to 25	
		131	1 to 20		131	1 to 20	
		139	1 to 25				
		140	1 to 25				
		141	1 to 25		1		
		142	1 to 25		1		
		143	1 to 25				
		190	2,3,4,5,6,7,8,9,13,14,15,16,17/1,17/2,18,24,25				
			9,10,11,12,19,20,21,22				
9	Gothra Mohatabad	1	24, 25	246	1	24, 25	
			21		2	21	
		3	1, 2, 9 to 11, 20		3	1, 2, 9 to 11, 20	
			3 to 9, 11, 25		4	3 to 9, 11, 25	
		5	15 to 17, 19 to 24		5	15 to 17, 19 to 24	
		6	16 to 17, 19 to 25		6	16, 17, 22 to 25	
			2 to 9, 12 to 19, 21, 22, 23 to 25		7	2 to 9, 12 to 19, 22/1, 22/2, 23 to 25	
		8	1 to 24		8	1 to 24	
		9	1 to 5, 7 to 14, 17 to 24		9	1to 5, 7 to 14, 17 to 24	
			1 to 25		10	1 to 4, 7 to 14, 17 to 24	
		11	1 to 25		11	1 to 25	
		12	1 to 25		12	2 to 9, 11 to 25	
		13	1 to 25		13	16, 25	
		14	1 to 25		14	5, 6, 15 to 17, 23 to 25	
		15	1 to 25		15	1 to 25	
		16	1 to 25		16	1 to 25	
		10			1		
		20	1 to 25		20	1 to 25	
					20 21	1 to 25 2 to 25	
		20	1 to 25				

	30 31 32 33 34 35 36	Killa No 1 to 25 1 to 25		Rect. No. 29 30 31 32 33	Killa No. 1 to 25 1 to 25 4 to 7, 14 to 17, 24, 25 2 to 2, 12 to 16, 22 to 25	Ha
	29 30 31 32 33 34 35 36	1 to 25 1 to 25 1 to 25 1 to 25 1 to 25 1 to 25 1 to 25		No. 29 30 31 32	1 to 25 1 to 25 4 to 7, 14 to 17, 24, 25	
	30 31 32 33 34 35 36	1 to 25 1 to 25 1 to 25 1 to 25 1 to 25 1 to 25 1 to 25		29 30 31 32	1 to 25 1 to 25 4 to 7, 14 to 17, 24, 25	
	30 31 32 33 34 35 36	1 to 25 1 to 25 1 to 25 1 to 25 1 to 25 1 to 25		30 31 32	1 to 25 4 to 7, 14 to 17, 24, 25	
	31 32 33 34 35 36	1 to 25 1 to 25 1 to 25 1 to 25 1 to 25		31 32	4 to 7, 14 to 17, 24, 25	-
	32 33 34 35 36	1 to 25 1 to 25 1 to 25		32		
	33 34 35 36	1 to 25 1 to 25			3 to 8, 13 to 18, 23 to 25	1
	34 35 36	1 to 25			1 to 25	1
	35 36			34	1 to 25	
	36			35	1 to 25	
		1 to 25		36	1 to 25	
		1 to 25		37	10, 11, 20 to 22	-
		1 to 25				1
		1 to 25	1	1		1
		1 to 25				
		1 to 25				
		1 to 25				
		1 to 25				
						-
wla hrajpur	17	11 to 13, 18 to 24	478	17	11 to 13, 18 to 24	
	18	15 to 17, 23 to 25		18	15 to 17, 23 to 25	
	19	16, 24, 25		19	16, 24, 25	
				20	6, 13 to 25	
	21	2 to 25				
				22	1 to 25	
				23	11 to 13, 18 to 23	1
	32	1 to3, 4/1, 7/2, 8 to 12, 13/1, 14/1, 17/2, 18/1, 18/2, 19 to 23,		32	1 to3, 4/1, 7/2, 8 to 12, 13/1, 14/1, 17/2, 18/1,	
				33		+
						+
						+
						+
						+
						+
						+
						+
				40		-
		18 19 20 21 22 23 32 33 34 35 36 37 38 39 40	$\begin{array}{c ccccccccccccccccccccccccccccccccccc$	18 $15 \text{ to } 17, 23 \text{ to } 25$ 19 $16, 24, 25$ 20 $6, 13 \text{ to } 25$ 21 $2 \text{ to } 25$ 22 $1 \text{ to } 25$ 23 $11 \text{ to } 13, 18 \text{ to } 23$ 32 $1 \text{ to } 3, 4/1, 7/2, 8 \text{ to } 12, 13/1, 14/1, 17/2, 18/1, 18/2, 19 \text{ to } 23, 24/1 33 1 \text{ to } 25 34 1 \text{ to } 25 35 1 \text{ to } 25 36 4 \text{ to } 7, 13 \text{ to } 18, 23 \text{ to } 25, 37 38 1 \text{ to } 25 39 1 \text{ to } 25 $	$\begin{array}{c ccccccccccccccccccccccccccccccccccc$	$\begin{array}{c c c c c c c c c c c c c c c c c c c $

Sr.No.	Name of Village		Khasra no. of area under Aravalli Plantation	Area in Ha	Khas	ra No. of area under sec. 4 and 5 overlapped with Aravalli Plantation	Overlappr ed area in
		Rect. No.			Rect.		На
			Killa No		No.	Killa No.	
		50	1,2,3/1, 8/2, 9 to 12, 13/1, 18/2, 19 to 22		50	1,2,3/1, 8/2, 9 to 12, 13/1, 18/2, 19 to 22	
		51	1 to 25		51	1 to 25	
		52	1 to 25		52	1 to 25	
		53	1 to 25		53	1 to 25	
		54	1 to 19, 21 to 25		54	1 to 19, 21 to 25	
		55	6, 15 to 17, 23 to 25		55	6, 15 to 17, 23 to 25	
		56	15 to 17, 23 to 25		56	15 to 17, 23 to 25	
		57	3 to 8, 11 to 25		57	3 to 8, 11 to 25	
		58	1 to 25		58	1 to 25	
		59	1 to 25		59	1 to 25	
		60	1 to 25		60	1 to 25	
		61	1 to 25		61	1 to 25	
		62	1,2,10,11,12/1,19/3,20,21,22/1		62	1,2,10,11,12/1,19/3,20,21,22/1	
		65	24/2,		65	24/2,	
		67	19, 20		67	19, 20	
		71	1/1, 10/2, 11/1, 20/2		71	1/1, 10/2, 11/1, 20/2	
			1 to 24, 25/1		72	1 to 24, 25/1	
		73	1 to 25		73	1 to 25	
		74	1 to 25		74	1 to 25	
		75	1 to 25		75	1 to 25	
		76	1 to 25		76	1 to 25	
		77	2 to 25		77	2 to 25	
		78	16, 24, 25		78	16, 24, 25	
		79	3 to 9, 12 to 25		79	3 to 9, 12 to 25	
		80	1 to 25		80	1 to 25	
		81	1 to 25		81	1 to 25	
		82	1 to 25		82	1 to 25	
		83	1 to 25		83	1 to 25	
		84	1 to 25		84	1 to 25	
		85	1 to 4, 5/1, 6/2, 7 to 14, 15/1, 16/2, 17 to 24, 25/1, 25/2		85	1 to 4, 5/1, 6/2, 7 to 14, 15/1, 16/2, 17 to 24, 25/1 25/2	,
		86	1/1, 10/2		86	1/1, 10/2	
		96	1 to 3, 4/1, 7/3, 8 to 12, 13/1, 13/2, 14/1, 19 to 21, 26		96	1 to 3, 4/1, 7/3, 8 to 12, 13/1, 13/2, 14/1, 19 to 21, 26	;
			1 to 25		97	1 to 25	
		98	1 to 25		98	1 to 25	
		99	1 to 25		99	1 to 25	

Sr.No.	Name of Village		Khasra no. of area under Aravalli Plantation	Area in Ha	Khas	ra No. of area under sec. 4 and 5 overlapped with Aravalli Plantation	Overlappr ed area in
		Rect. No.			Rect.		На
			Killa No		No.	Killa No.	
		100	1 to 25		100	1 to 25	
		101	1 to 25		101	1 to 25	
		102	1 to 25		102	1 to 25	
		103	5,6,14 to 17, 23 to 25,		103	5,6,14 to 17, 23 to 25,	
			6, 14 to 19, 22, 23,		104	6, 14 to 19, 22, 23,	
		105	1 to 15		105	1 to 15	
		106	1 to 16		106	1 to 16	
		107	1 to 20, 22 to 25		107	1 to 20, 22 to 25	
		108	1 to 25		108	1 to 25	
		109	1 to 25		109	1 to 25	1
			1 to 15, 17 to 23				1
		111	1 to 5, 8 to 10				
		125	1 to 10		125	1 to 10	
		126	1 to 10		126	1 to 10	
		127	4 to 6		127	4 to 6	
11	Kot Kharkhara		891,892,894,895,896,897,898min, 899 to 912	642		891, 892, 894 to 912	
			873, 863, 878, 883, 884, 880, 881,				
			637, 673, 885min, 886min, 887min				
			1min., 3, 5, 8, 10, 11, 12, 40, 41min, 308				
			882, 876, 836, 721, 725, 732, 826, 832,				
			674, 729, 719, 720,				
			822, 726, 718, 673, 786,				
12	Manger		85 to 107, 478,479,480,481	473		85 to 107, 480,481	
13	Lakarpur		8,9,11 to 13, 17 to 25	146	9	4 to 9, 11 to 25	
		18	16/2, 17 to 24, 25/1		18	16/2, 17 to 24, 25/1	
		19	1,7 to 25		19	1, 7 to 14, 17 to 24	
		20	1 to 25		20	1 to 25	
		21	2 to 25		21	2 to 25	
		22	16,24,25		22	16,24,25	
		23	4 to 7, 14,15		23	4 to 7, 14,15	
		24	1 to 25		24	1 to 17, 24, 25	
		25	1 to 25		25	1 to 25	

Sr.No.	Name of Village		Khasra no. of area under Aravalli Plantation	Area in Ha	Khas	ra No. of area under sec. 4 and 5 overlapped with Aravalli Plantation	Overlappr ed area in
		Rect. No.	Killa No		Rect. No.	Killa No.	На
		26	4/1/2, 7,10/2,11 to 14, 17 to 24		26	4/1/2, 7,10/2,11 to 14, 17 to 24	
		33	1 to 4, 5/1,5/2, 6 to 13,19,20		33	1 to 4, 5/1,5/2, 6 to 13,19,20	
		34	1 to 25		34	1 to 25	
		35	4 to 7, 11 to 25		35	4 to 7, 11 to 25	_
		38	1 to 25		38	1 to 8, 13, 15, 16, 25	
		39	1 to 23		39	1 to4, 8 to 13, 18 to 23	
		46	1 to4, 7 to 14, 17 to 23, 24/1		46	1 to 4, 7 to 14, 17 to 23, 24/1	
		40	1 to 25		40	5, 6, 15, 16, 21/1, 25	
14	BADKHAL	7	1 to 25	470	7	1 to 25	
	BABITIAL	9	21		9	21	-
			1 to 25		12	1 to 25	
		13	1 to 25		13	1 to 25	
		14	1 to 25		14	1 to 25	
		15	1 to 25		15	1 to 25	
		16	15 to 17, 23 to 25		16	15 to 17, 23 to 25	
		17	15, 16, 17, 23 to 25		17	15, 16, 17, 23 to 25	
		18	2 to 25		18	2 to 25	
		19	1 to 25		19	1 to 25	
		20	1 to 14, 17 to 24		20	1 to 14, 17 to 24	
		21	1 to 10, 13 to 18, 23 to 25		21	1 to 10, 13 to 18, 23 to 25	
		23	1 to 25		23	1 to 25	
		28	1 to 25		28	1 to 25	
		29	3 to 8, 13 to 25,		29	3 to 8, 13 to 25,	
		30	1 to 4, 7 to 14, 16 to 25		30	1 to 4, 7 to 14, 16 to 25	
		31	1 to 25		31	1 to 25	
		32	1 to 25		32	1 to 25	
		33	2 to 25		33	2 to 25	
		34	6, 13 to 19, 22 to 25,		34	6, 13 to 19, 22 to 25,	
		35	2 to 8, 13 to 17, 25		35	2 to 8, 13 to 17, 25	
		36	1 to 25		36	1 to 25	
		37	1 to 25		37	1 to 25	
		38	1 to 25		38	1 to 25	
		39	1 to 25		39	1 to 25	
		40	1 to 25		40	1 to 25	
		41	1to 25		41	1to 25	
		42	1 to 5, 9 to 12, 18 to 25		42	1 to 5, 9 to 12, 18 to 25	

Sr.No.	Name of Village		Khasra no. of area under Aravalli Plantation	Area in Ha	Khas	ra No. of area under sec. 4 and 5 overlapped with Aravalli Plantation	Overlappr ed area in
		Rect. No.			Rect.		На
			Killa No		No.	Killa No.	
			1 to 25,		51	1 to 25,	
			1 to 25		52	1 to 25	
			1 to 19, 23 to 25		53	1 to 19, 23 to 25	
			1 to 25		55	1 to 25	
			1 to 10, 12 to 19, 23 to 25		56	1 to 10, 12 to 19, 23 to 25	
		57	5		57	5	
			3 to 7, 14 to 16,		58	3 to 7, 14 to 16,	
		59	1 to 25		59	1 to 25	
		60	16 to 25		60	16 to 25	
		61	1 to 25		61	1 to 25	
			1 to 25		62	1 to 25	
			3 to 7, 15 to 16		63	3 to 7, 15 to 16	
			1 to 25		76	1 to 25	
			1to 25		77	1to 25	
			1 to 25		78	1 to 25	
		79	1 to 25		79	1 to 25	
			1 to 25		80	1 to 25	
			1 to 9, 12 to 18, 23 to 25		81	1 to 9, 12 to 18, 23 to 25	
			3 to 7, 14 to 17, 25		82	3 to 7, 14 to 17, 25	
			1 to 25,		83	1 to 25,	
			1 to 24		84	1 to 24	
			1 to 19, 23 to 25		85	1 to 19, 23 to 25	
			1 to 25		86	1 to 25	
			1 to 24		104	1 to 24	
			4 to 6, 15 to 16			4 to 6, 15 to 16	
			1 to 3, 10		106	1 to 3, 10	
		107	1 to 14, 18 to 20		107	1 to 14, 18 to 20	
			Tota	3636			

Divisional Forest Officer, Faridabad

Name of Village		Khasra no. of area under Aravalli Plantation	Area in Ha	Kha	sra No. of area under sec. 4 and 5 overlapped with Aravalli Plantation
	Rec. No.			•	Killa No.
		Killa No			
Bhankri					1 to 20
		1 to 15, 16 min, 17 to 19, 20 min			
			42 Ha		

Divisional Forest Officer, Faridabad DRO

Deputy Commissioner,

Faridabad

Faridabad

Overlappred area in Ha	

Name of Village	Khasra no. of area under Aravalli Plantation		Area in Ha	Khasra No. of area under sec. 4 and 5 overlapped with Aravalli Plantation		
	Rec. No.			`	Killa No.	
		Killa No				
Khori				10	16, 25	
Jamalpur	1	16 to 18, 22 to 25				
	2	14 to 25		11	5 , 6, 15 to 17, 25	
	3	7, 8,9, 11, 12, 15, 16, 17, 18, 20, 22, 23, 24				
	8	1 to 25				
	9	2 to 25				
	12	1 to 25				
	13	1 to 25				
	24	1 to 10				
	25	1 to 8				
		Mandawar				
		Rect. No./ Killa no.				
	1	16 to 19, 22 to 25				
	2	21, 22				
	3	1 to 4, 8 to 10, 19 to 21				
	4	2 to 9, 12 to 15				
	5	25				
	6	2 to 5, 7 to 13				
		Rozka Gujjar				
		Khasra no.				
		96 min, 97, 98, 105 min, 106 min, 107, 108 min,				
		109 min, 110 min.	232 Ha			
		Divisional Forest Officer,	DRO		Deputy Commissioner,	
		Faridabad	Faridabad		Faridabad	

Overlappre area in Ha	d '
	—
	_

Name of Village	Khasra no. of area under Aravalli Plantation		Area in Ha	Khasra No. of area under sec. 4 and 5 overlapped with Aravalli Plantation		
	Rec. No.	Kille No		`	Killa No.	
Sirohi	1	Killa No 1, 2, 3, 4, 5/1, 6/1, 6/2, 7 to 10				
	2	2/2		5	15, 16, 25	
	3	1/1, 1/2, 2, 9 to 12, 19 to 23		6	1/2, 2/1, 9/2, 10, 11, 12/1, 19/2, 20,21/1, 22/1	
	4	3 to 8, 12 to 19, 21 to 25		14	1/1, 10/2, 11/1, 20/2, 21/1	
	5	16, 25		16	3 to 8, 12 to 19, 22 to 25	
	6	1/1, 1/2, 2/1, 2/2, 3 to 8, 9/1, 9/2, 10, 11, 12/1, 12/2, 13 to		17	1/1, 10/3, 11/1, 20/3, 21/1	
		17/1, 17/2, 18, 19/1, 19/2, 20, 21/1, 21/2, 22, 23, 24/1, 24/2, 25		29	1/1	
	7	1/1, 1/2, 2/1, 3, 4, 7, 8, 9, 10/1, 10/2, 11/1, 11/2, 12 to 14, 16/1, 17 to 24, 25/1		30	1to 4, 5/1,6/2, 7 to 14, 15/1, 16/2,16/3, 17 to 25	
	14	1/1, 1/2, 2, 3/1, 3/2, 4/1, 4/2, 5/1, 5/2, 6 7/1, 7/2,		31	25	
		8, 9, 10/1, 10/2, 11/1, 11/2, 12, 13/1,		32	5 to 7, 14 to 18	
		20/1, 20/2, 21/1, 21/2,		33	1 to 15, 17 to 20	
	15	5, 6, 7, 14 to 17, 23 to 25				
	16	3 to 8, 13 to 19, 22 to 25				
	17	1/1,10/1, 11/1,				
		20/3, 21/1, 21/2, 22/1, 22/2				
	29	1/1, 1/2, 2/1, 9/2, 10/3, 10/1, 10/2, 11/1	1			
	64	Gar mumkeen Khala				
			84 Ha			

Divisional Forest Officer, Faridabad DRO Faridabad


Overlappred area in Ha

Name of Village	Khasra no. of area under Aravalli Plantation		Area in Ha	Khasra No. of area under sec. 4 and 5 overlapped with Aravalli Plantation		
	Rec. No.			•	Killa No.	
		Killa No				
Dhauj	1	18, 21 to 23				
-	2	20,21				
	3	1 to 4, 6, 8 to25				
	4	5 to 8, 13 to 18, 23 to 25				
	5	2 to 9, 12 to 19, 22 to 25 1 to 25				
	6	1, 2, 8 to13, 17 to 24				
	8	10 to 12, 19 to 23				
	9	1 to 25				
	10	1 to 25				
	11	2 to 9, 12 to 19, 22 to 25				
	12	1 to 10, 13 to 17, 24, 25				
	13	1 to 25				
	14	1 to 25				
	15	1 to 25				
	16	9 to 12, 19 to 21, 22/1				
	24	1,2/1,9/2,10,11,12/1,19/2,20,21,22/1				
	25	1 to 25				
	26	1 to 25				
	27	1 to 25				
	28	4 to 6, 15,16,25				
	73	9, 10, 11, 12, 19, 20, 21, 22				
	74	6, 7, 14, 15, 16, 17, 24, 25				
	75	4, 5, 6, 7, 14, 15, 16, 17, 24, 25				
	76	1, 2, 9, 10, 11, 12, 13, 18, 19, 20, 21, 22, 23				
	95	1, 2, 3, 8, 9, 10, 11, 12, 13, 18, 19, 22, 23				
	96	4, 5, 6				
	107	12/2, 18, 19, 22, 23, 24				
	124	1 to 25	151 Ha			
		Divisional Forest Officer,	DRO		Deputy Commissioner,	
		Faridabad	Faridabad		Faridabad	

Overlappred area in Ha	


	Khasra no. of area under Aravalli Plantation	Area in Ha	Khasra No. of area under sec. 4 and 5 overlapped with Aravalli Plantation		
Rec. No.	Killa No	Ì	` Killa No.		
	11min, 12min, 36min, 37min, 43min, 44min, 47min, 48, 49min, 50min, 51min, 53min				
	54min, 55min, 56min, 57min, 58min, 1379min, 1387min, 1378, 1388min		1 to 60, 62, 134, 139, 173, 210, 213, 218, 243, 245, 246 249, 250, 402, 415, 432, 478, 480, 503, 506, 514, 525, 533, 590, 604, 639, 642, 647, 654, 659, 680, 684, 690.		
			704, 782, 787, 807, 808, 833, 893, 917, 920, 939, 974, 999, 1059, 1077, 1092, 1101, 1104, 1111, 1132, 1141,		
			1142, 1150, 1181, 1183, 1194, 1197, 1205, 1219, 1224 1228, 1233, 1235, 1238, 1266, 1294, 1308, 1316, 1319		
			min, 1327, 1330, 1339, 1351, 1359 min, 1362, 1368, 1371, 1374, 1378 min, 1379, 1383, 1350, 1381, 1385, 1397,		
		180 Ha	1386, 1387, 1388, 1389, 1390, 1395, 1404, 1408, 1427 1446, 1473, 1506, 1556, 1680		
	Rec. No.	Killa No 11min, 12min, 36min, 37min, 43min, 44min, 47min, 48, 49min, 50min, 51min, 53min 50min, 51min, 53min 54min, 55min, 56min, 57min, 58min, 1379min, 1387min, 1378,	Killa No Killa No 11min, 12min, 36min, 37min, 43min, 44min, 47min, 48, 49min, 50min, 51min, 53min 54min, 55min, 53min 54min, 55min, 56min, 57min, 58min, 1379min, 1387min, 1378, 1388min 6		

Divisional Forest Officer, Faridabad DRO Faridabad



Name of Village	Khasra no. of area under Aravalli Plantation		Area in Ha	Khasra No. of area under sec. 4 and 5 overlapped with Aravalli Plantation		
	Rec. No.			`	Killa No.	
		Killa No				
Silakhari				11	1 to 15	
	1	16, 17, 23 to 25				
	2	21			Nurpur Dhumuspur	
	3	1, 9 to 12, 19 to 22		10	1 to 4, 5/1, 5/2, 6/1, 6/2, 7 to 9, 13 to 18, 24, 25	
	4	3 to 9, 12 to 19, 21 to 25				
	5	1 to 25				
	6	1,2,6, 9 to12, 14 to 17, 18/1,18/2, 19 to 25				
	7	10,11, 19 to 21, 22/1				
	9	1/1,10/2				
	10	1 to 5, 6/2, 7 to 14, 15/1				
	12	6, 13 to 15				
		Nurpur Dhumuspur				
	1	16, 17/1,17/2,18,23,24/1,24/2,25				
	2	18 to 25				
	7	1,2,8 to12,13/1,18/2,19 to 22, 23/1				
	8	1 to20, 21/1,21/2,22/1,22/2,23/1,23/2,24/1,24/2,25				
	9	4/1,4/2, 5 to7, 15,16 ,1 to 4, 5/1,5/2,6/1,6/2,7 to 9, 13 to 18, 24,25				
	11	1,2,3/1,8/3,8/4,9,10/1,10/2,11/1,11/2,12/1,12/2,13/1,18/2,1 9/1,19/2,20 to 22				
			66 Ha			

Divisional Forest Officer, Faridabad DRO Faridabad



Name of Village	Khasra no. of area under Aravalli Plantation		Area in Ha	ła Khasra No. of area under sec. 4 and 5 overlapped with Aravalli Plantation		
	Rec. No.	Killa No		`	Killa No.	
PALI	35	25		1	19 to 22	
	36	3 to 9, 11 to 25		2	1 to 3, 8 to 14, 16 to 25	
	37	1 to 25		3	5 to 7, 14 to 18, 23 to 25	
	42	19, 20, 21, 22, 23		4	16, 25	
	43	6 to 25		5	3 to 9, 12 to 25	
	44	1 to 25		6	1 to 25	
	45	1 to 25		7	1, 10 to 12, 18 to 23	
	46	4,5,6,7, 13 to 18, 22 to 25		8	20, 21	
	54	6,15,16,24,25		9	1 to 4, 7 to 25	
	55	1 to 25		10	1 to 25	
	56	1 to 25		11	1 to 25	
	57	1 to 25		12	4 to 7, 11 to 25	
	58	1 to 25		13	16 to 18, 23 to 25	
	59	1 to 25		14	6, 12 to 19, 22 to 25	
	60	whole		15	6 to 25	
	62	whole		16	2 to 25	
	63	1 to 25		17	1 to 25	
	64	1 to 25		18	1 to 25	
	65	1 to 25		19	1 to 25	
	66	1 to 25		20	1 to 25	
	67	1 to 25		21	1, 2, 9 to 13, 18 to 23	
	68	4,5,6,7,14,15,16,17,24,25		22	1 to4, 7 to 14, 16 to 25	
	69	4,5,6,7,13,14,15,16,17,18,23,24,25		23	1 to 25	
	76	1,2,9,10,11,12,19,20,21,22		24	1 to 25	
	78	1 to 25		25	1 to 25	
	79	1 to 25		26	1 to 25	
	80	1 to 25		27	1 to 25	
	81	1 to 25		28	1 to 25	
	82	whole		29	2 to 25	
	86	1 to 25		30	16 to 25	
	87	1 to 25		31	4 to 7, 14 to 17, 24 and 25	
	88	1 to 25		32	1 to 25	
	89	4,5,6,7,15,16,17,18,24,25		33	1 to 25	
	95	3,4,5,6,7,8,16,17,18,19,20,21,23,24,25		34	1 to 25	
	96	1 to 25		35	1 to 25	
	97	1 to 25		36	1 to 25	
	98	1 to 25				
	99	1 to 25		38	1 to 25	

100			39	1 to 25
103			40	10, 11, 19 to 22
104	1 to 25		41	1, 2, 9 to 13, 18 to 24
105	1 to 25		42	1 to 25
106	1 to 25		43	1 to 25
110	3 to8, 14,15,16,17,24,25			
111	1 to 25			
112	1 to 25		46	1 to 25
122	1 to 25		47	1 to 25
123	1 to 25		48	1 to 25
124	1 to 25		49	1 to 25
128	1 to 25		50	4 to 7, 14 to 17, 24 and 25
129	1 to 25		51	4 to 7, 14 to 17, 24 and 25
130	1 to 25		52	1 to 25
131	1 to 20		53	1 to 25
139	1 to 25		54	1 to 25
140	1 to 25		60	1 to 4, 6 to 25
141	1 to 25		61	11, 20, 21
142	1 to 25		111	13 to 18, 23 to 25
143	1 to 25		112	11 to 25
190	2,3,4,5,6,7,8,9,13,14,15,16,17/1,17/2,18,24,25		113	11 to 14, 17 to 24
191			122	1 to 4, 7 to 25,
			124	3 to 8, 13 to 18, 23 to 25
			129	13 to 18, 23 to 25
		405 Ha		

Divisional Forest Officer,


Faridabad

DRO Faridabad






Name of Village	Khasra no. of area under Aravalli Plantation		Area in Ha	Khasra No. of area under sec. 4 and 5 overlapped with Aravalli Plantation	
	Rec. No.	Killa No		•	Killa No.
Gothra Mobatabad	1	24, 25		5	15 to 17, 19 to 25
	2	21		6	16, 17, 22 to 25
	3	1, 2, 9 to 11, 20		7	2 to 9, 12 to 19, 22/1, 22/2, 23 to 25
	4	3 to 9, 11, 25		8	1 to 25
	5	15 to 17, 19 to 24		10	1 to 4, 7 to 14, 17 to 24
	6	16 to 17, 19 to 25		12	2 to 9, 11 to 25
	7	2 to 9, 12 to 19, 21, 22, 23 to 25		13	16, 25
	8	1 to 24		14	5, 6, 15 to 17, 23 to 25
	9	1to 5, 7 to 14, 17 to 24		17	1 to 4, 7 to 14, 17 to 24
	10	Whole		18	1 to 4, 7 to 14, 13 to 25
	11	1 to 25		19	1 to 25
	12	Whole		21	2 to 25
	13	Whole		22	2 to 9, 13 to 18, 24, 25
	14	Whole		23	1 to 25
	15	1 to 25		24	1 to 25
	16	1 to 25		25	1 to 25
	20	1 to 25		26	1, 10 to 12, 19 to 23
	21	Whole		27	1 to 3, 7 to 14, 17 to 25
	27	whole		31	4 to 7, 14 to 17, 24, 25
	28	1 to 25		32	3 to 8, 13 to 18, 23 to 25
	29	1 to 25		36	1 to 25
	30	1 to 25		37	10, 11, 20 to 22
	31	Whole			
	32	Whole			
	33	1 to 25			
	34	1 to 25			
	35	1 to 25			
	36	whole			
	37	whole			
	38	whole			
	39	1 to 25			
	40	1 to 25			
	41	1 to 25			
	42	1 to 25			
	43	whole	246 Ha		
	Divisional Forest Officer,		DRO		Deputy Commissioner,
		Faridabad	Faridabad		Faridabad



Name of Village	Khasra no. of area under Aravalli Plantation		Area in Ha	Khasra No. of area under sec. 4 and 5 overlapped with Aravalli Plantation	
	Rec. No.			•	Killa No.
межа	17	Killa No 11 to 13, 18 to 24		56	15 to 17, 23, to 25,
Mahrainur	18	15 to 17, 23 to 25		50	3 to 8, 11 to 25
	10			-	
		16, 24, 25		58	1 to 25
	20	6, 13 to 25		59	1 to 25
	21	2 to 25		60	1 to 25
	22	1 to 25		61	1 to 25
	23	11 to 13, 18 to 23		62	1, 2, 10, 11, 12/1, 19/3, 20, 21, 22/1
	32	1 to3, 4/1, 7/2, 8 to 12, 13/1, 14/1, 17/2, 18/1, 18/2, 19 to 23, 24/1		65	24/2
<u> </u>	33	1 to 25		67	19, 20
	34	1 to 25			
	35			71	1/1, 10/2, 11/1, 20/2
		1 to 25		72	1 to 24, 25/1
	36	4 to 7, 13 to 18, 23 to 25,		86	
	37	3 to 8, 12 to 19, 21 to 25,		96	1 to 3, 4/1, 7/3, 8 to 12, 13/1, 13/2, 14/1, 18/2, 19 to 22,
	38	1 to 25		110	1 to 25
	39	1 to 25		111	1 to 25
	40	1 to 25		112	1,2,3/1,5/1,5/2,6/2,7/2,8/2,9/2,10,11, 12/1, 13/2,
	41	1 to 3, 4/1, 7/2, 8 to 13, 14/1, 17/2, 18 to 22, 23/1,		113	14/2.15/1. 15/3. 16/2. 17/2. 18/2. 19/3. 20/2. 21/2. 22/2. 1/2, 10/2, 11/2, 20/3,
	50	1,2,3/1, 8/2, 9 to 12, 13/1, 18/2, 19 to 22		122	1, 2/2, 3/1, 4/1, 5/1, 6/3, 7/1, 8/1, 8/3, 9 to 12, 13/1, 14/1,
	51	1 to 25			
				123	1 to 10, 12 to 18
	52	1 to 25		124	1 to 10
	53	1 to 25			
	54	1 to 19, 21 to 25			
	55	6, 15 to 17, 23 to 25		127	4 to 6
	56	15 to 17, 23 to 25			
	57	3 to 8, 11 to 25			
	58	1 to 25			
	59	1 to 25			
	60	1 to 25			
	61	1 to 25			
	62	1,2,10,11,12/1,19/3,20,21,22/1			
	65	24/2,			
	67	19, 20			
	71	1/1, 10/2, 11/1, 20/2			
	72	1 to 24, 25/1			
	73	1 to 25			


	Faridabad	Faridabad		Faridabad
	Divisional Forest Officer,	DRO		Deputy Commissioner,
		1	<u> </u>	
127	4 to 6	4/0 Ha		
126	1 to 10	478 Ha	1	
125	1 to 10			
111	1 to 5, 8 to 10			
110	1 to 15, 17 to 23	1		
109	1 to 25	1		
107	1 to 25			
108	1 to 16 1 to 20, 22 to 25			
105	1 to 15 1 to 16			
104	6, 14 to 19, 22, 23,			
103 104	5,6,14 to 17, 23 to 25,			
102	1 to 25			
101	1 to 25	+		
100	1 to 25			
99	1 to 25			
98	1 to 25			
97	1 to 25			
96	1 to 3, 4/1, 7/3, 8 to 12, 13/1, 13/2, 14/1, 19 to 21, 26			
86	1/1, 10/2			
85	1 to 4, 5/1, 6/2, 7 to 14, 15/1, 16/2, 17 to 24, 25/1, 25/2			
84	1 to 25			
82	1 to 25			
81 82	1 to 25 1 to 25			
80	1 to 25	+		
79	3 to 9, 12 to 25			
78	16, 24, 25			
77				
76	1 to 25 2 to 25			
75	1 to 25			
74	1 to 25			





Name of Village	Khasra no. of area under Aravalli Plantation		Area in Ha	Khasra No. of area under sec. 4 and 5 overlapped with Aravalli Plantation	
	Rec. No.			•	Killa No.
		Killa No			
Kot Kharkhara		891,892,894,895,896,897,898min, 899 to 912			
		873, 863, 878, 883, 884, 880, 881,			
		637, 673, 885min, 886min, 887min			
		1min., 3, 5, 8, 10, 11, 12, 40, 41min, 308			
		882, 876, 836, 721, 725, 732, 826, 832,			
		674, 729, 719, 720,			
		822, 726, 718, 673, 786,			
			642 Ha		

Divisional Forest Officer, Faridabad DRO Faridabad Deputy Commissioner, Faridabad




Name of Village	Khasra no. of area under Aravalli Plantation		Area in Ha	Khasra No. of area under sec. 4 and 5 overlapped with Aravalli Plantation		
	Rec. No.			•	Killa No.	
		Killa No				
Ankhir				1	16 to 18, 21 to 25	
				2	11 to 25	
				3	11 to 25	
				4	19 to 24	
				5	18 to 23, 24/1	
				6	9 to 13, 16 to 25	
				7	6 to 25	
				8	6 to 25	
				9	6 to 25	
				10	1 to 25	
				11	1 to 25	
				12	1 to 25	
				13	1 to 25	
				14	4 to 9, 11 to 25	
				15	9 to 18, 25	
				16	1 to 10, 12 to 19, 24, 25	
				17	1 to 25	
				18	1 to 25	
				19	1 to 25	
				20	1 to 25	
				21	1 to 25	
				22	1 to 25	
				23	1 to 25	
				24	1 to 25	
				25	1,2,3/1,4/1,8/2,9 to 11, 12/1,13/1,13/3,18/2, 19/1,19/3,	
				28	1, 2/1, 3/1, 9/2, 10, 11/1, 12/1, 20/2, 21/1	
				29	1 to 24, 25/1	
				30	1 to 25	
				31	1 to 25	
			l l	32	1 to 25	
				33	1 to 25	
				34	1 to 25	
				35	1 to 10, 12 to 17, 25	
				36	2 to 6	
				37	1 to 9, 13 to 16	
				38	1 to 25	
	1 1			39	1 to 25	

	40	1 to 25
	41	1 to 7, 9 to 12, 14, 15, 19 to 23
	42	1 to 4, 5/1, 6/2, 7/2, 8 to 13, 14/1, 20
	43	1/1
	48	1 to 4, 7 to 14, 15/1, 16/2, 17 to 23, 25/1
	49	1 to 25
	50	1 to 25
	51	1 to 9, 13 to 17, 24, 25
	52	5
	53	1 to 19, 23 to 25
	54	1 to 25
	55	1to4, 5/1, 6/2, 7 to 14, 15/1, 16/2, 16/3, 17 to 24, 25/1, 25/3
	56	20/3, 21/1
	61	1 to 4, 5/2, 6/2, 7/2, 5 to 10, 11/13, 11/24, 11/25, 11/26 11/27, 11/28, 12/4, 12/13, 12/17, 12/24, 12/26, 12/27, 12/39, 12/40, 13, 14/1, 16/3, 17/1, 17/3, 18/2, 19 to 22 23/1, 24/2
	64	17, 23
	65	1, 2, 3/1, 3/3, 4/2, 8/3, 9 to 12, 13/1
	77	

Divisional Forest Officer, Faridabad DRO Faridabad Deputy Commissioner, Faridabad







Name of Village	Khasra no	o. of area under Aravalli Plantation	Area in Ha	Khasra No. of a	Overlappred area in Ha	
	Rec. No.			Rec. No.		
		Killa No			Killa No	
Manger		85 to 107, 478,479,480,481	473 Ha			

Divisional Forest Officer, Faridabad DRO Faridabad Deputy Commissioner,

Faridabad

Name of Village	Khasra no. of area under Aravalli Plantation		Area in Ha	a Khasra No. of area under sec. 4 and 5 overlapped with Aravalli Plantation		
	Rec. No.	Killa No		`	Killa No.	
akarpur	9	8,9,11 to 13, 17 to 25		3	24	
	18	16/2, 17 to 24, 25/1		5	4/2/2, 7/2, 18/2/2	
	19	1,7 to 25		6	10/3, 11/1, 11/3	
	20	1 to 25		7	6, 14, 15/1, 16 to 19, 21 to 23, 25/1/1, 25/1/2	
	21	2 to 25		8	16, 17, 22 to 25	
	22	16,24,25		9	4 to 9, 11 to 25	
	23	4 to 7, 14,15		10	1 to 3, 6/2, 7 to 14, 15/1	
	24	1 to 25		19	1to4, 5/1, 5/2, 6 to 11, 12/1, 12/2,13, 14, 17 to 24	
	25	1 to 25		24	1 to 17, 24, 25	
	26	4/ _{1/2} , 7,10/2,11 to 14, 17 to 24		38	1 to 8, 13, 15, 16, 25	
	33	1 to 4, 5/1,5/2, 6 to 13,19,20		39	1 to 4, 18 to 23, 8 to 13	
	34	1 to 25		47	5, 6, 15, 16, 21/1, 25	
	35	4 to 7, 11 to 25		67		
	38	1 to 25		69		
	39	1 to4, 8 to 13, 18 to 23		171/2		
	46	1 to4, 7 to 14, 17 to 23, 24/1		184		
	47	1 to 25		200/1		
				203/2		
				205/1		
				221		
				222		
			146 Ha			
		Divisional Forest Officer,	DRO		Deputy Commissioner,	
		Faridabad	Faridabad		Faridabad	



Name of Village	Khasra no. of area under Aravalli Plantation		Area in Ha	Khasra No. of area under sec. 4 and 5 overlapped with Aravalli Plantation	
	Rec. No.			`	Killa No.
		Killa No			
BADKHAL	7	1 to 25		1	21
	9	21		2	21, 22
	12	1 to 25		3	1, 9 to 12, 17 to 25
	13	1 to 25		4	5, 6, 15, 16, 24, 25
	14	1 to 25		5	4 to 8, 13 to 19, 22 to 25
	15	1 to 25		6	1 to 25
	16	15 to 17, 23 to 25		10	20, 21
	17	15, 16, 17, 23 to 25		11	1, 2, 8 to 14, 16 to 25
	18	2 to 25		20	1 to 25
	19	1 to 25		21	1 to 25
	20	1 to 14, 17 to 24		22	1 to 25
				24	1, 2, 8 to 13, 17 to 25
	21	1 to 10, 13 to 18, 23 to 25			
	23	1 to 25		25	1, 10 to 12, 18 to 22, 23
	28	1 to 25		26	1 to 25
	29	3 to 8, 13 to 25,		27	1 to 25
	30	1 to 4, 7 to 14, 16 to 25		29	1 to 25
	31	1 to 25		30	1 to 25
	32	1 to 25		43	1 to 25
	33	2 to 25		44	1 to 4, 6 to 25
	34	6, 13 to 19, 22 to 25,		45	20 to 22
	35	2 to 8, 13 to 17, 25		47	1, 2/1, 10, 11/1
	36	1 to 25		48	1 to 25
	37	1 to 25		49	1 to 25
	38	1 to 25		50	1 to 25
	39	1 to 25		53	1 to 25
	40	1 to 25		54	1 to 25
	41	1to 25		60	1 to 25
	42	1 to 5, 9 to 12, 18 to 25		63	1 to 25
	51	1 to 25,		64	1 to 25
	52	1 to 25		65	1 to 25
	53	1 to 19, 23 to 25		66	1 to 4, 5/1, 7 to 14, 18 to 23, 24/1
	55	1 to 25		68	2/2/2
	56	1 to 10, 12 to 19, 23 to 25		74	1 to 3, 4/1, 7/2, 8 to 14, 18 to 23
	57	5		75	1 to 25
	58	3 to 7, 14 to 16,		82	3 to 7, 14 to 17, 25
	59	1 to 25		87	1 to 14, 17 to 25

		Faridabad	Faridabad		Faridabad
		Divisional Forest Officer,	DRO		Deputy Commissioner,
			470 Ha		
1	107	1 to 14, 18 to 20		220	
1	106	1 to 3, 10		219	
	105	4 to 6, 15 to 16		217	
	104	1 to 24		134	7/2, 8/2, 9
8	36	1 to 25		124	5/2, 6/2, 7/1, 8/2, 12/2, 13/2, 14, 15, 18, 19/1, 20/1, 21, 22
8	35	1 to 19, 23 to 25		123	1/2, 2/2, 3, 4/1, 4/2, 5/1/1, 9, 10
8	34	1 to 24		113	3/2, 4/2/2, 7/3/2, 8/2/2, 9/2, 11/2, 12/2/1, 13/1/1, 19/2/2,
8	33	1 to 25,		112	16/2, 17/1, 22/2, 23/2, 24/2, 25/1
8	32	3 to 7, 14 to 17, 25		111	1/1, 2/1, 10/1
8	31	1 to 9, 12 to 18, 23 to 25		110	1, 2/1, 5/2, 6/1, 9/2, 9/3, 10, 11, 12/1,19/2/2, 20/2
8	30	1 to 25		109	2 to 8, 14, 15, 16/1, 17
	79	1 to 25		108	5, 6
-	78	1 to 25		107	1 to 14, 16 to 20
	77	1to 25		104	1 to 25
	76	1 to 25		102	1 to 21, 22/1, 23/1, 23/2, 23/3, 23/4, 24/1, 25
	52 53	3 to 7, 15 to 16		102	1to4, 5/1, 6/2,7/2, 8to12, 13/1, 14/1, 18/2,19 to22, 23/1
-	52	1 to 25		101	1/2, 2/1, 9/3, 10/1
6	50 51	16 to 25 1 to 25		88 89	1 to 25 1, 2, 10 to 12, 18/2, 19/2, 20, 21, 22/1



