





Ek Bharat Shreshtha Bharat



एक भारत श्रेष्ट भारत



Telangana partnered with Haryana
April-June 2021



Report on

Quick Glance of the States



Compiled & designed by- EPTRI ENVIS Hyderabad, Telangana, & ENVIS Hub Haryana 30th June, 2021



Ek Bharat Shreshtha Bharat

Ek Bharat Shreshtha Bharat (EBSB) programm aims to enhance interaction & promote mutual understanding between people of different states/UTs through the concept of state/UT pairing. The states in collaboration carry out activities to promote a sustained and structured cultural connect in the areas of language learning, culture, traditions & music, tourism & cuisine, sports and sharing of best practices, etc.

About ENVIS

The Economic Division implements the Environmental Information System (ENVIS) Scheme. The ENVIS serves as a single-stop webenabled repository of comprehensive environmental information with collection, collation, storage, retrieval and dissemination of the same through a nationwide network of ENVIS Hubs (hosted by the Environment/ Forest Department of State Governments/ UT Administrations) and ENVIS Resource Partners (RPs) (hosted by environment related governmental and non-governmental organizations/institutes of professional excellence). Economic Division handles the following areas of work related to the revamped ENVIS Scheme, after termination of the XIIFive Year Plan.

Glance of the States






Telangana became the 29th state of India (on June 2, 2014). (Now it is the 28th state of India because Union government divided Jammu and Kashmir into two union territories) It was previously a part of Andhra Pradesh. Before India became independent, the area now called Telangana was included in part of the state of Hyderabad, governed by the Nizams, which comprised two divisions, namely Warangal and Medak was merged into the Indian Union in 1948. At that time the region was as per the 2011 Census, the region had a population of 35,193,978, which accounted for 41.6% of the population of Andhra Pradesh. Telangana is divided into 33 districts.



The capital of Telangana is **Hyderabad.**

Area-Telangana/Area 112,077 km²





Haryana was founded on 1966 when the former state of Punjab was divided into Haryana and the modern Punjab. Delhi, Punjab, Rajasthan, Himachal Pradesh and Uttar Pradesh share the boundaries with the State. The state was a major contributor to the "Harit Kranti", the green revolution and is a good blend of traditional and modern cultures but with the decadal change in land use, climate change effect on the environment, flora and fauna which may become the Probable threat to sustainable developed state in future.



The capital of Haryana is **Chandigarh**.

Area-Haryana/Area 44.212 km²







Demography

Telangana is the 28th state of India, formed on the 2nd of June 2014. The state has an area of 1,12,077 Sq. Km. and has a **population** of 3,50,03,674.

Actual Population	3,50,03,674.
Male	17,611,633
Female	17,392,041
Sex Ratio (Female per 1000 Males)	988 Ratio
Density of Population	312 per Sq. Km

Haryana State constituted on First November 1966. The State has an area of 44,212 Sq. Km. and total Population of 25,351,462. As per census 2011.

Actual Population	25,351,462
Male	13,494,734
Female	11,856,728
Sex Ratio (Female per 1000 Males)	831 Ratio
Density of Population	573 per sq km.

Geographical Attributes

Telangana is a semi-arid area and has a predominantly hot and dry climate. Summers start in March, and peak in May with average high temperatures in the 42 °C (108 °F) range. The monsoon arrives in June and lasts until September with about 755 mm (29.7 inches) of precipitation.



Up to 42 °C



Up to 4.3 °C



The climate of Haryana is very hot in summer and cold in winters. The temperature falls to the lowest in January and reaches up to 50 °C during the months of May and June. Winter months have average temperatures in the range 3 °C to 9 °C and the summer months temperatures are higher in the range of 48 °C to 35 °C. About 80% of the rainfall occurs in the monsoon season during the months of July and September.



Up to 50 °C



Up to 3 °C to 9 °C



Languages Spoken

Haryana

Telugu is the official language of Telangana where as Urdu is the second official language of the state. These two languages are spoken by more than 85 percent of Telangana people. Besides, these two languages, Hindi is another popular language in Telangana. There are also many tribal languages spoken in Telangana.

Know frequently used terms in Telugu:

- Greet someone- Namaskaram (నమస్కారం)
- Brother- Anna (මෙන්න්)
- Sister- Akka (ভেইি)
- Mother- Amma (అమమ)
- **Father-** Nana (おろろ)
- Giving respect using- Garu (గక్రమ)

Haryanvi, also known as Bangru, is the northernmost dialect of the Hindi language. It is most widely spoken in the North Indian state of Haryana, and in Delhi. According to linguistic research, Haryanvi is very similar to Braj Bhasha and has 65% lexical similarity with the Bagri language. The term Haryanvi is also used for people from Haryana.

Know frequently used terms in Haryanvi:

- Greet someone-Ram Ram (राम राम)
- Brother- Bhai (भाई)
- Sister-Bebe (बेबे)
- Mother-Maa (中i)
- Father-Bapu (বাपু)
- Giving respect using- Dhanyawad (धन्यवाद)

Learn few vernacular terms used by the states

Telugu



Bendakaya



Sepu



Vankaya



Aratipandu



Tomata



Mammidipandu



Aloogadda



Jammakaya

Haryanvi



Bhindi



Seb



Baigan



Kela



Tamatar



Aaam




Alu




Amrud

Telangana Cuisine is typically spicy and ingredients such as tamarind, sesame seeds, red chillies and asafoetida are widely used in a variety of vegetarian and non-vegetarian dishes.



Haryanvi cuisine is like the people of Haryana - simple, earthy and inextricably linked to the land. The 'Land of Rotis' is an apt title for Haryana, as people are fond of eating different kinds of rotis here. Wheat rotis are common and so are baajre ki roti (tikkad) and Milk ,Makhan ,curd etc.



Festivals Telangana Haryana


In Telangana, one can clearly witness the composite, pluralistic and inclusive culture and traditions. Be it Bathukamma, Sankranthi, Ramzan, Moharram, or Christmas, the region is a beacon of secular

traditions and festive glory.











INTERNATIONAL GITA









HOLI

These are the main popular festivals of Haryana. Almost

every Indian festival is celebrated in Haryana. You can see the

reflection of Mojor festivals of Haryana in the images here.







BAISAKHI MELA

PEERLA PANDUGA (MUHARRAM)



















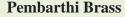




Arts & Crafts

Telangana state is a blessed land, thriving with vibrant arts and crafts scene. Each region has a unique story to tell. The patronage of kings and dynasties for several centuries led to a unique synthesis of various cultures, which is clearly visible in the development of a unique arts and crafts tradition in the state.

Cherival Scroll Paintings







Dhokra

Banjara **Embroidery Bidri Craft**





Art and craft of Haryana mainly covers the range of pottery, embroidery and weaving. Colourful Phulkari dupatta of Haryana is famous in India and abroad. Art and craft of Haryana also include sculpture and murals both of Persian and Mughal style. Phulkari

Zari Jutti









Sandalwood carving





Mudha making





Traditional Attire

Traditional Women wear sari in most parts of the state. Langa Voni, Shalwar kameez, and Churidaar are popular among the unmarried Women. Some of the famous sarees made in **Telangana** are Saree, Pochampally Gadwal sari. Pochampally sarees have been popular since the early 1800s.



Women of Haryana show a white attire is a status symbol special affinity towards colours. for men. Their basic trousseau includes Daaman, Kurti & Chunder. The men generally wear 'Dhoti', the wraparound cloth, tucked in between the legs with a whitecoloured kurta worn on top of it. 'Pagri' is the traditional headgear for men, which is now worn mainly by the old villagers.





With a cultural history that dates back to thousands of centuries, dance, music, and art still hold the age-old quintessence. So, here are some of the most popular folk dances of Telangana.: Perini Siva tandavam, Dappu Dance, Lambadi, Gussadi Dance, Oggu Katha.









Music in Telangana comprises of Folk music and Carnatic music. Tollywood has its own special place among the common masses and film music in Telugu language too is very popular here. Let us delve deeper into various types of folk music, Carnatic music and Film music prevalent in Telangana.

Music in Telangana

Folk music (Janapadham): Popular composer Anamacharya is believed to have written hundreds of folk songs in Telugu in the 14th century. Tribes such as Dasari, Jangama, Chenchu, Baind and Kuruva have aided to propagate these folk songs as they keep moving from one place to place being gypsies.



The different dance forms of the state of Haryana are: Ras Leela , Phag Dance or Phalgun or "Faag" Dance, Daph Dance, Dhamal Dance, Loor, Gugga Dance.









Folk music of Haryana has two main forms: classical folk music of Haryana and desi folk music of Haryana (country music of Haryana). They take the form of ballads and pangs of parting of lovers, valor and bravery, harvest and happiness.

- •There are many different folk singing styles prevalent in Haryana like Gharwa Gayan, Jhoolana, Patka, Rasia, etc.
- •The singers who sing these songs are called "Bhajans" and

there are many Bhajan parties performing all over Haryana. The religious songs are based on simple tunes sung to the Khartal(clappers), Dholak, Sarangi, Dhol and Harmonium.



Telangana

Tourists places

Haryana

Charminar



Ramoji Film City.







Birla Mandir Hussain Sagar Lake.


Nizams Museum.





Morni Hill station





Kalpana Chawla Planetarium



Braham Sarovar Kingdom of Kurukshetra



Dreams

Kurukshetra Panorama & **Science Centre**





Star Monument Panjokhra Sahib Gurudwara



Nada Sahib Gurudwara



Nahar Singh Mahal



Forest cover

24.05 percent

He said as against the total geographical area of 2.77 crore in the state, Telangana has 66.66 lakh acres of forest area. The **forest cover** constitutes.

24.05 percent of the total geographical of area Telangana as against national average of 21.34 %



Telangana Ku Haritha Haaram, a flagship programme of the Telangana Government envisages to increase the present 24% tree cover in the State to 33% of the total geographical area of the State in the year 2014-15.



As per the State of Forest Report (SFR-2011), Published by Forest Survey of India, the Forest Cover in Haryana is 1608 Sq. km. and Trees outside Forests (TOF) is 1395 Sq. km. Thus, the total Forest and Tree Cover in Haryana is 3003 Sq. km. which is 6.8% of the total geographic area of Haryana.

Telangana Rivers

Haryana

Telangana is separated from Andhra Pradesh by the Krishna River, which acts as a geographical divider between the two. The Krishna River is the third-longest river of the country, originating in the Satara District of Maharashtra in the Western Ghats. Bhima is one of the prominent tributaries of Krishna River in Telangana. River Godavari, the other most important river of Telangana, is the second-longest river of the country. The river Manjeera is one of its

major tributaries.

- Godavari River
- ☐ Krishna River
- ☐ Bhima River
- Manjira River■ Musi River
- ☐ Paleru River

TILINGAM

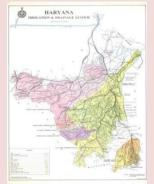
INTERNATION

INTERNAT

The Kaleshwaram Lift Irrigation Project is a multi-purpose irrigation project on the Godavari River in Kaleshwaram, Bhupalpally, Telangana, India. Currently the world"s largest multi-stage lift irrigation project.

Rivers in State fall mainly within Indus and Ganga basins. River Ghaggar-sub basin and its tributaries in the west of the state caters to the Indus basin, while river Yamuna and its tributaries in the east make up the portion of the Ganga basin. Basic details of Rivers flowing in/through state:

- ☐ Indus Basin (Ghaggar Sub Basin)
- ☐ Markanda River
- ☐ Kaushalya River
- ☐ Tangri River
- ☐ Dohan and Krishnavati Rivers
- ☐ Sahibi River
- Saraswati/Sarsuti



State Symbols



The State Bird -Palapitta (Indian Roller or Blue Jay)



The State Tree
- Jammi
Chettu (Proso
pis Cineraria).



The State Animal -Jinka (Deer)



The State Flower -Tangedu (Ta nner's Cassia).



State Bird-Black Francolin, Kaala Teetar (Francolinus francolinus)



State Animal-Black Buck, Kala Hiran (Antelope cervicapra)



State Tree-Pipal, Scientific Name: Ficus religiosa



State Flower-Indian lotus, The Water Lily

Wildlife sanctuaries

- •KBR NATIONAL PARK
- •MAHAVIR HARINA VANASTHALI NATIONAL PARK
- •MRUGAVANI NATIONAL PARK
- ·SHIVARAM WILDLIFE SANCTUARY
- •KINNERASANI WILDLIFE SANCTUARY
- •ETURNAGARAM WILDLIFE SANCTUARY
- **·UJWALA AND DEER PARKS**
- •KAWAL WILDLIFE SANCTUARY
- •JANNARAM WILDLIFE SANCTUARY
- •NAGARJUNSAGAR SRISAILAM TIGER RESERVE
- PAKHAL WILDLIFE SANCTUARY
- •POCHARAM SANCTUARY
- PRANAHITA WILDLIFE SANCTUARY
- •MANJIRA WILDLIFE SANCTUARY
- •SHAMIRPET DEER PARK
- •ALI SAGAR DEER PARK







Wildlife Sanctuaries

Government of Haryana maintains the following Wildlife Sanctuaries:

- Bhindawas Wildlife Sanctuary, Jhajjar
- Khaparwas Wildlife Sanctuary, Jhajjar
- Nahar Wildlife Sanctuary, Rewari
- Chhilchhila Wildlife Sanctuary, Kurukshetra
- Kalesar Wildlife Sanctuary, Yamunanagar
- Abubshahar Wildlife Sanctuary, Sirsa
- Khol Hi-Raitan Wildlife Sanctuary, Panchkula
- Bir Shikargah Wildlife Sanctuary, Panchkula

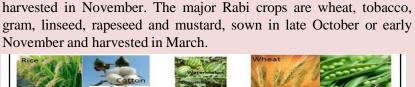
Animal & Bird Breeding Centers

The Forests Department of Haryana runs the following breeding centres in the state:

- Chinkara Breeding Centre, Kairu, Bhiwani
- Crocodile Breeding Centre, Bhor Saidan, Kurukshetra
- Peacock & Chinkara Breeding Centre, Jhabua, Rewari
- Pheasant Breeding Centre, Morni, Panchkula
- Vulture Conservation and Breeding Centre, Pinjore

Major Crops cultivated

Telangana state has considered agriculture as its primary goal to improve farmer community wellness, educate on latest technical farming knowledge, train framers to boost the agricultural production and productivity. In three major zones namely, Northern Zone, Central Zone and Southern Zone. Crops that are grown in Telangana are Rice, Maize/ Corn, Red Gram, Green Gram, Jowar, Sesame, Castor, Cotton, Groundnut, Soyabean, Black Gram to mention a few.







The major Kharif crops are rice, jowar, bajra, maize, cotton, jute,

sugarcane, sesame and groundnut, sown in April and May and



Bibliography

- https://haryanatourism.gov.in/fairs-and-festivals
- https://www.telanganatourism.gov.in/
- https://www.mapsofindia.com/maps/telangana/
- https://www.mapsofindia.com/maps/haryana/
- https://www.telangana.gov.in/about/state-profile
- https://www.census2011.co.in/census/state/haryana.html
- https://haryana.gov.in/demography/
- •https://data.telangana.gov.in/dataset/forest-coverage/resource/6667c9d5-bee0-47a2a19f 6583b67b402c#{view graph:{graphOptions:{hooks:{processOffset:{}},bindEvents:{}}}},graphOptions:{hooks:{processOffset:{}},bindEvents:{}}}}
- •http://haryanaforest.gov.in/enus/About us#:~:text=As%20per%20India%20State%20of,6.49%25%20of%20its% 20geographical%20area

We thank ENVIS Haryana for sharing the requisite information in preparing this document.

Host institute

Environment Protection Training & Research Institute





Shri. Adhar Sinha, IAS
Spl. Chief Secretary to Govt.,
Govt. of Telangana Director General, EPTRI.



ENVIS Hub ON STATUS OF ENVIRONMENT AND RELATED ISSUES FOR TELANGANA ENVIRONMENT PROTECTION TRAINING & RESEARCH INSTITUTE

91/4, Gachibowli,, Hyderabad, Telangana 500032, India. _Ph: 040-67567520, 040-67567511 Fax: 040-67567535

URL: http://apenvis.nic.in
Email: ap@envis.nic.in



Host institute

Directorate of Environnent & Climate Change





Mr. Ravi Parkash Gupta, IAS Spl. Secretary, to Govt. of Haryana and Director, Environment & Climate change Department



ENVIS HUB ON STATUS OF ENVIRONMENT AND RELATED ISSUES FOR HARYANA

Directorate of Environnent & Climate Change S.C.O. 1-3 (2nd Floor), Sector-17D, Chandigarh, Haryana Phone: 0172-4691353

E-mail: haryana-envis@hry.gov.in, envishubharyana@gmail.com

Website: https://envis.haryana.gov.in/